#### **South Item 6**

#### DC/19/4197/FUL

Demolition of existing bungalow, construction of four new dwellings and associated garages, parking, access and landscaping

Pinetrees, Purdis Farm Lane, Purdis Farm, IP3 8UF





## Site location plan



#### Site plan











Existing Building Footprint: 228m Existing Overall Site Area: 1443m



#### Aerial view Google ©





# View of site from Bucklesham Road

Google ©







































Site









#### Block plan



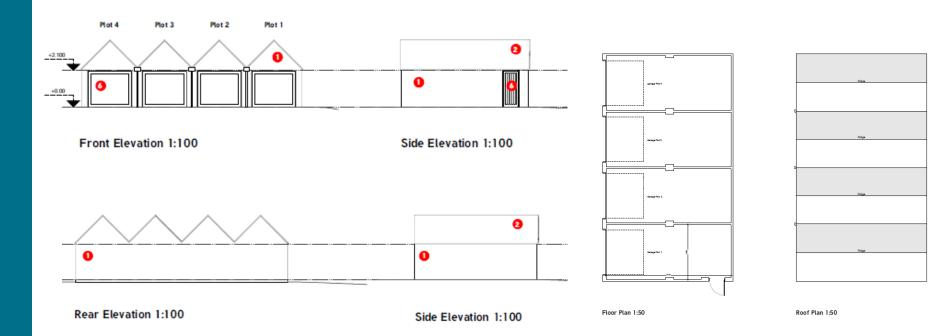
### Street elevation



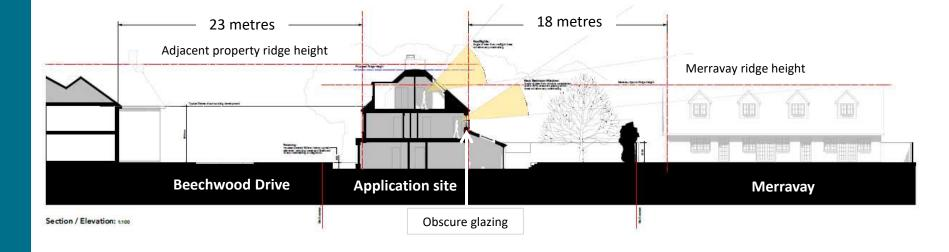
### Floor plans and elevations



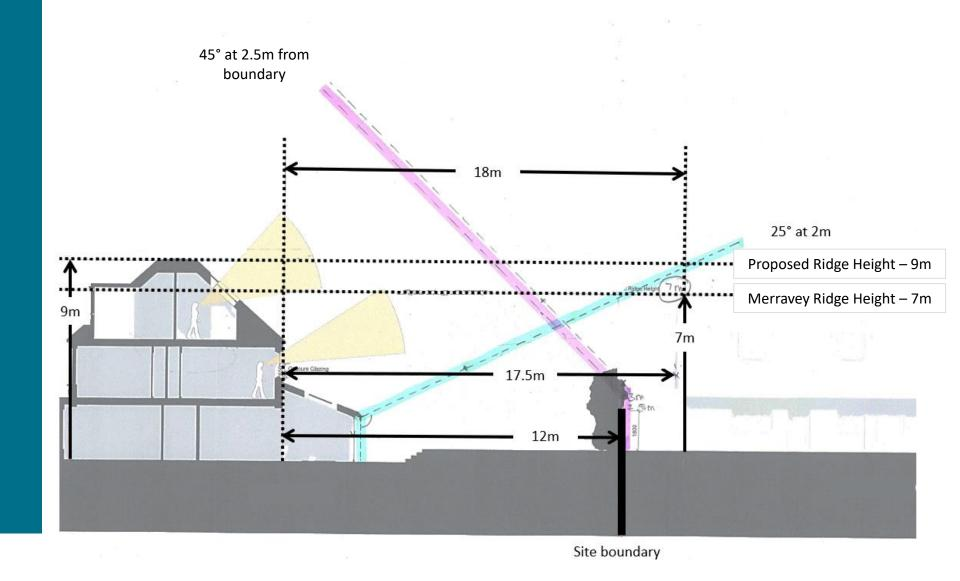
## Garage floor plans and elevations



#### Street elevation



## Height in relation to boundary



#### Elevations



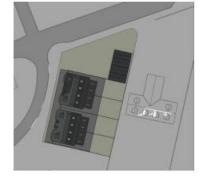
## Shadow analysis



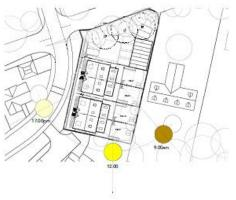
December 22nd (Winter Solstice) 09:00



12:00



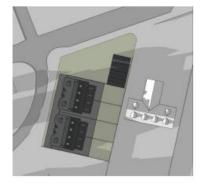
17:00



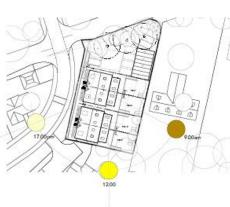
March 20th (Spring Equinox) 09:00




12:00

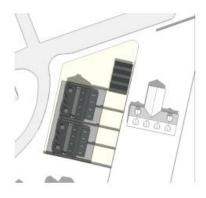


17:00

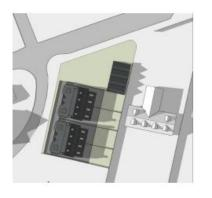




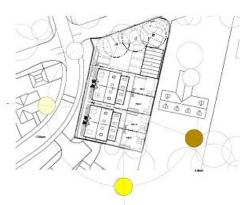
June 20th (Summer Soltice) 09:00



12:00



17:00



Proposed streetscene



## View from Merravay



## View from first floor rear bedroom





Approval subject to conditions outlined in the report