DC/20/0616/FUL

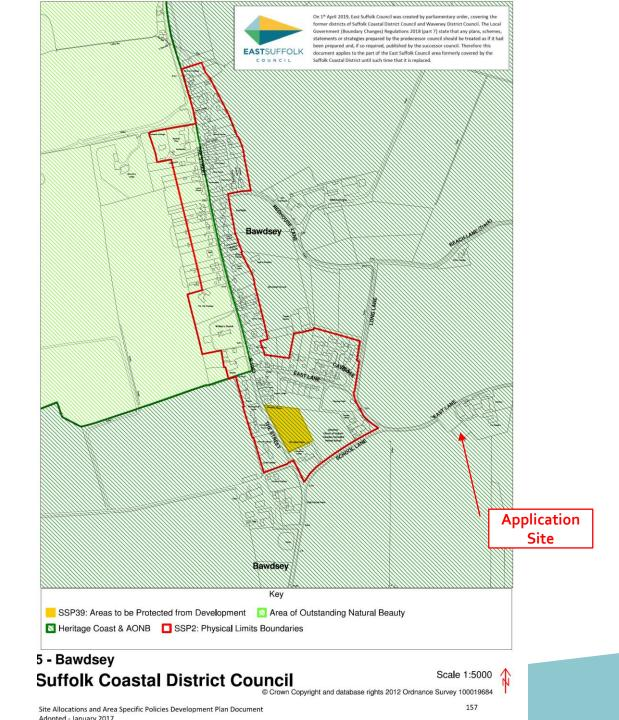
Demolition of side wings and conversion of barn to a dwelling, erection of associated cartlodge, lifting of concrete apron and associated landscaping.

Seventeen Acres Barn, East Lane, Bawdsey, Suffolk




Planning Advisory Panel 28th April 2020

Site Location Plan



Google Satellite Image







Job Title	Drawing Scale @ A3	Drawn by
SEVENTEEN ACRES BARN, EAST LANE, BAWDSEY	NA	AB
Drawing Name	Job number	Figure number
LVA - Viewpoint receptor - 6	PL424	10

Receptor description: Users – Pedestrians, Bird Watchers, Sea Fishing amenity users, Dog Walkers December 18 2019 – clear visibility. Photographs taken between 11.00am and 13.00pm. State of tide – half tide (High tide due 15.43) The gable of the Barn is partially seen from this angle but it is a dominant feature for the road user and pedestrian. The scale of the structure is reduced by mature trees and hedges.

View from the junction between Red House Lane and Long Lane





View from Long Lane



View from junction between Long Lane and East Lane



View from junction between East Lane and School Lane (part of the Coast Path)

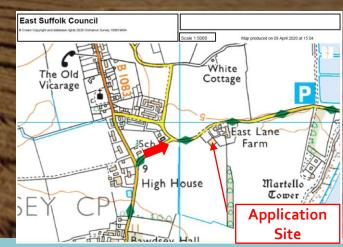






The site


Google



×

View from junction between School Lane and Ferry Road





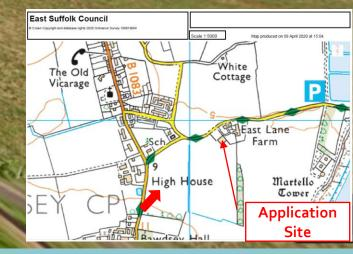



TILD P Bawdson Hall

View from Ferry Road

The site

Google





SEVENTEEN ACRES BARN, EAST LANE, NA AB BAWDSEY Drawing scale (e) AS Drawin by Drawing scale (e) AS Drawin by AB Drawing scale (e) AS Drawin by AB Drawing scale (e) AS Drawin by BawDSEY Drawing scale (e) AS Drawin by AB

Receptor description: Users – Pedestrians, Bird Watchers, Sea Fishing amenity users, Dog Walkers December 18 2019 – clear visibility. Photographs taken between 11.00am and 13.00pm. State of tide – half tide (High tide due 15.43) The Barn is clearly in view but if the viewer was walking directly to the shore it would be likely the Barn was glimpsed only. It is a dominant structure form this viewpoint.

Application

Site

The northern end of the barn and concrete apron





The south-western corner of the barn

<complex-block>

The southern end of the building



View from the front of the site looking west along East Lane

Google

Eastla

The School











Job Title	Drawing Scale @ A3	Drawn by
SEVENTEEN ACRES BARN, EAST LANE, BAWDSEY	NA	AB
Drawing Name	Job number	Figure number
LVA - Viewpoint receptor - 2	PL424	06

Viewpoint Location: Sequential Coastal Path No 7 (Looking West 680m)

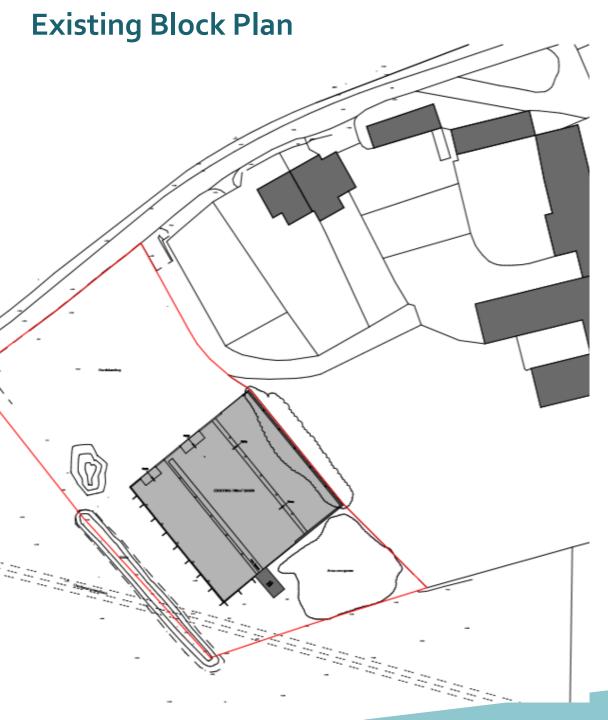
Receptor description: Users - Pedestrians, Bird Watchers, Sea Fishing amenity users, Dog Walkers. December 18 2019 - clear visibility. Photographs taken between 11.00am and 13.00pm. State of tide - High tide due 15.43 Looking East towards Seventeen Acre Barn. The site is not visible due to the scale of the adjacent Barn at The Stables with mature trees in the village centre clearly visible above the Stable Barn ridge line. Pine trees are a dominant feature and add scale to the visual effect.



View from the bank at the eastern end of Beach Lane, Alderton – looking south towards the site



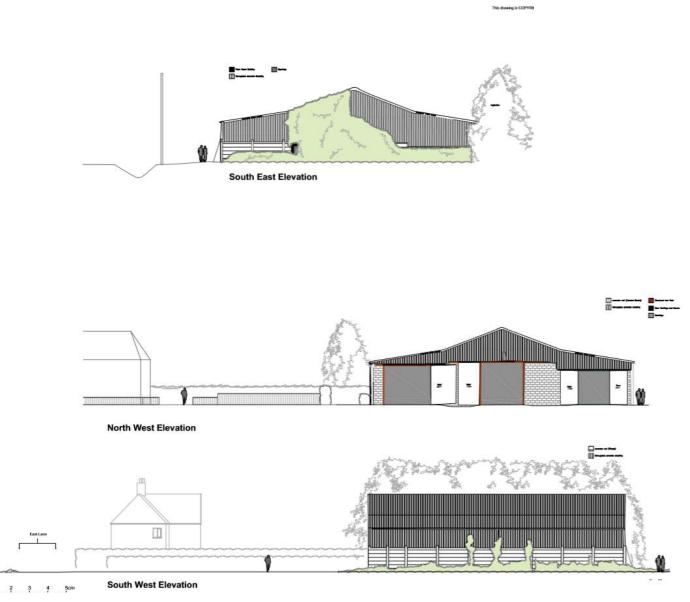




Proposed Block Plan



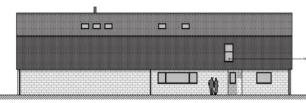
Existing Elevations



Proposed Elevations




South East Elevation



North East Elevation



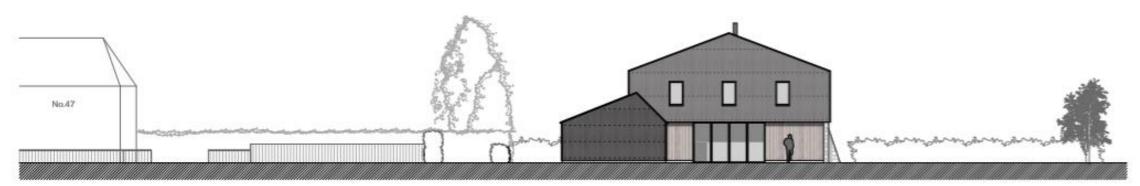


South West Elevation

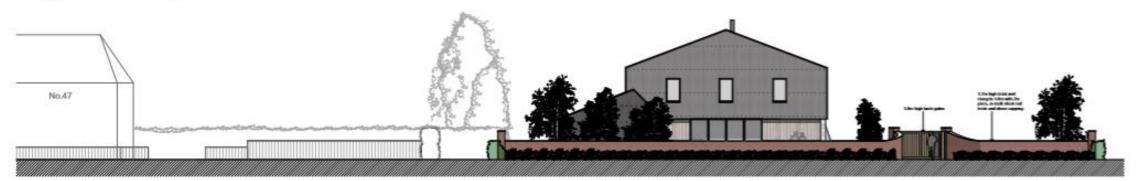
Proposed Street Scenes



South West Site Elevation

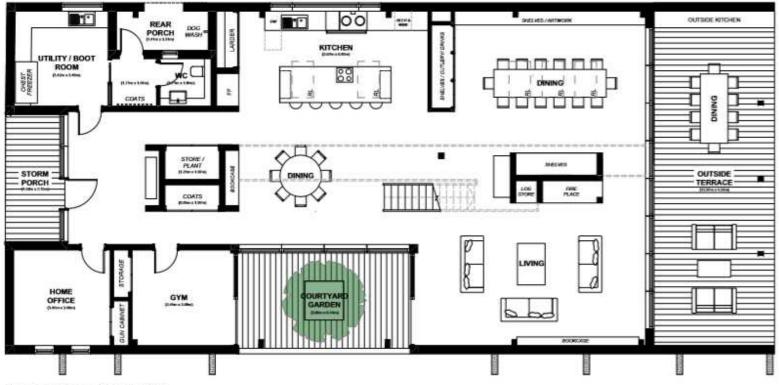


North West Site Elevation

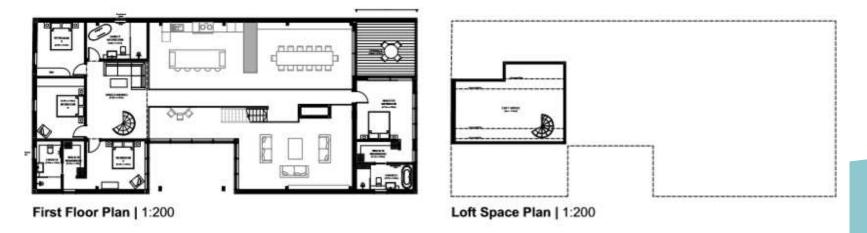


North West Street Elevation from East Lane

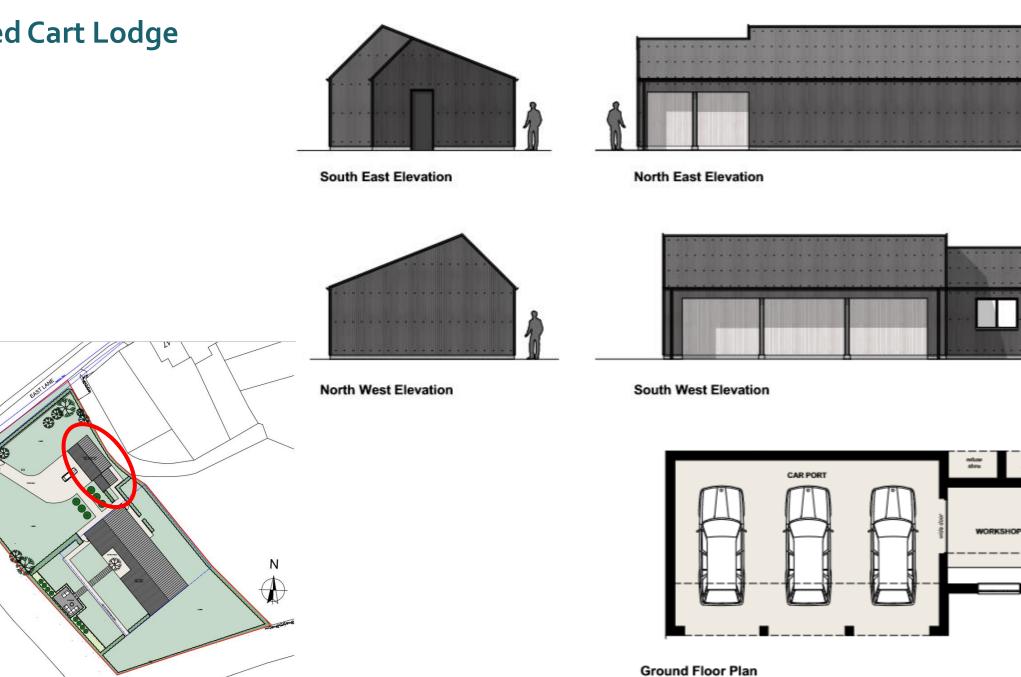
Proposed Floor Plans



Ground Floor Plan | 1:100



Proposed Cart Lodge



Recommendation

Refuse for the reasons set out in the report