

Habitats Regulations Assessment Screening Statement

Draft Historic Environment Supplementary Planning Document

December 2020

Contents

1.	Introduction	1
2.	Protected sites covered by this report	3
3.	Historic Environment Supplementary Planning Document	
4.	Other Plans and Projects	5
5.	Assessment of likely significant effects of the Draft Historic Environment	
Sup	plementary Planning Document (SPD) on European protected sites	6
7.	Summary and conclusions	.11
App	endix 1: Sources of background information	.12
App	pendix 2: Locations of European protected sites	.13
Eur	opean protected sites within 20km of the East Suffolk Council- Waveney Local	
Plar	า Area	.13
Eur	opean protected sites within 20km of the East Suffolk Council- Suffolk Coastal	
Loc	al Plan Area	.17
App	pendix 3: Relevant European protected sites	.21
App	pendix 4: Natural England Consultation Response	.31

1. Introduction

- 1.1 The European Habitats Directive¹ and Wild Birds Directive² provide protection for sites that are of exceptional importance in respect of rare, endangered or vulnerable natural habitats and species. The network consists of Special Areas of Conservation (SACs) and Special Protection Areas (SPAs). Both types can also be referred to as European Sites. The National Planning Policy Framework (NPPF) also states that Ramsar sites should be afforded the same level of protection as the European sites.
- 1.2 The requirement to undertake Habitats Regulation Assessment (HRA) of plans and projects is set out in the Conservation of Habitats and Species Regulations (2017) (as amended).
- 1.3 Regulation 105 of the Conservation of Habitats and Species Regulations (2017) states:

'Where a land use plan:

- (a) Is likely to have a significant effect on a European site or a European offshore marine site (either alone or in combination with other plans or projects), and
- (b) Is not directly connected with or necessary to the management of the site, The plan-making authority for that plan must, before the plan is given effect, make an appropriate assessment of the implications for the site in view of that site's conservation objectives.'
- 1.4 The HRA is therefore undertaken in stages and should conclude whether or not a proposal or policy would adversely affect the integrity of any sites.
 - Stage 1: Determining whether a plan is likely to have a significant effect on a European site. This needs to take account of the likely impacts in combination with other relevant plans and projects. This assessment should be made using the precautionary principle. The screening assessment must reflect the outcomes of the 2018 judgement of the Court of Justice of the European

-

¹ 92/43/EEC

² 2009/147/EEC

Union³, which has ruled that where mitigation is necessary this must be identified through an Appropriate Assessment.

Stage 2: Carrying out Appropriate Assessment and ascertaining the effect on site integrity. The effects of the plan on the conservation objectives of sites should be assessed, to ascertain whether the plan has an adverse effect on the integrity of a European site.

Stage 3: Identifying mitigation measures and alternative solutions. The aim of this stage is to find ways of avoiding or significantly reducing adverse impacts, so that site integrity is no longer at risk. If there are still likely to be negative impacts, the option should be dropped, unless exceptionally it can be justified by imperative reasons of overriding public interest.

- 1.5 The draft Historic Environment Supplementary Planning Document (SPD) is being produced by East Suffolk Council. The SPD will apply to the whole of the East Suffolk Council area, excluding the parts of East Suffolk that are within the Broads National Park, for which the Broads Authority is the local planning authority. This report considers whether there are likely to be significant effects on protected European sites and where a full Appropriate Assessment may be required.
- 1.6 East Suffolk Council is covered by two Local Plans, the East Suffolk Council Suffolk Coastal Local Plan adopted September 2020 and the Waveney Local Plan adopted March 2019. In addition, the Broads Local Plan covers the Broads Authority area of the District.
- 1.7 The Suffolk Coastal Local Plan and the Waveney Local Plan were both subject to Habitats Regulations Assessment as part of their production. Where screening identified a likely significant effect, Appropriate Assessment was undertaken and the mitigation measures identified were incorporated within the Plans, resulting in conclusions that the plans will not lead to any adverse effects on European wildlife sites within and in the vicinity of the (then) Suffolk Coastal and Waveney Districts. Both Appropriate Assessments identified

³ C-323/17 – People over Wind, Peter Sweetman v Coillte Teoranta

recreational disturbance particularly from dog walkers as a significant effect. The Council has subsequently produced a Recreational Avoidance and Mitigation Strategy and requires payment towards mitigation from residential developments within 13km of the protected European sites.

2. Protected sites covered by this report

2.1 Sites included in this assessment are listed in Table 1. This includes all sites that are within 20km of East Suffolk Council. The locations of the sites are shown on maps in Appendix 2 and the Qualifying Features and Conservation Objectives of the sites are contained in Appendix 3, along with a summary of the pressures and threats as documented in the Appropriate Assessments for the Local Plans.

Table 1: Relevant European protected sites

Name
Alde-Ore and Butley Estuaries SAC,
Alde-Ore Estuary SPA, Ramsar
Benacre to Easton Bavents SPA
Benacre to Easton Bavents Lagoons SAC
Breydon Water SPA, Ramsar
Broadland SPA, Ramsar
Deben Estuary SPA, Ramsar
Dew's Ponds SAC
Great Yarmouth North Denes SPA
Haisborough, Hammond and Winterton SAC
Minsmere to Walberswick Heaths & Marshes SAC
Minsmere – Walberswick SPA, Ramsar
Norfolk Valley Fens SAC
Outer Thames Estuary SPA
Orfordness – Shingle Street SAC
Sandlings SPA
Southern North Sea SAC
Staverton Park and The Thicks, Wantisden SAC
Stour and Orwell Estuaries SPA, Ramsar
The Broads SAC
Winterton-Horsey Dunes SAC

3. Historic Environment Supplementary Planning Document

- 3.1 This HRA report reviews the draft Historic Environment Supplementary Planning Document (SPD).
- 3.3 The draft Historic Environment SPD provides information and advice concerning the conservation and enhancement of the historic environment, in relation to any proposal potentially affecting the significance of a heritage asset. The guidance contained in the draft SPD will assist in the implementation of Local Plan and Neighbourhood Plan policies for East Suffolk regarding the historic environment. The SPD, when adopted, will be a material consideration in determination of applications for planning permission and Listed Building Consent.
- 3.4 Chapters 1 to 4 of the SPD set out the policy context and purpose of the SPD, describing some key elements of the historic environment that are addressed in the guidance (Listed Buildings and Conservation areas). These sections are descriptive and have therefore not been included in the screening table in section 5 of this report.
- 3.5 Chapters 5 to 17 set out detailed guidance for owners and developers of historic buildings and heritage assets. These chapters cover a number of aspects and considerations, including extensions, sustainability, alterations and conversions. These chapters have been included in the screening table in section 5 of this report.
- 3.6 Chapter 18 gives further guidance for those wishing to make a planning application affecting a heritage asset. This chapter is focused on the information that will need to be submitted alongside such an application, it is descriptive and has therefore not been included in the screening table in section 5 of this report.
- 3.7 The SPD also includes 3 appendices. These are descriptive and have therefore not been included in the screening table in section 5 of this report.

4. Other Plans and Projects

- 4.1 Regulation 105 of the Habitats Regulations requires consideration to be given to whether a Plan will have an effect either alone or in combination with other plans or projects.
- 4.2 As noted in the introduction, the other key plans are the Local Plans. The Local Plans set out the broad scale and distribution of development across the area of East Suffolk formerly covered by Suffolk Coastal District and Waveney District.
- 4.5 The draft Historic Environment Supplementary Planning Document (SPD) adds detail to policies within both the Suffolk Coastal Local Plan and the Waveney Local Plan, specifically policies SCLP11.3-11.8 of the Suffolk Coastal Local Plan and policies WLP8.37-8.40 of the Waveney Local Plan.
- 4.6 A screening process considered each policy in the Suffolk Coastal and Waveney Local Plans and concluded whether significant effects were likely and if Appropriate Assessment was therefore needed. The Appropriate Assessments of the Suffolk Coastal and Waveney Local Plans considered the following themes:
 - Recreation pressure,
 - Air quality and traffic emissions,
 - Biodiversity net gain,
 - Urbanisation,
 - Water quality, resources and treatment, and
 - Flood risk and coastal erosion.
- 4.7 Mitigation measures were identified within the Appropriate Assessments and incorporated within both Local Plans, resulting in a conclusion that neither plan would lead to any adverse effects on European wildlife sites within and in the vicinity of the (then) Suffolk Coastal and Waveney Districts.

- 5. Assessment of likely significant effects of the Draft Historic Environment Supplementary Planning Document (SPD) on European protected sites
- 5.1 Table 3 below considers each relevant section of the draft Historic Environment Supplementary Planning Document (SPD) in relation to whether there is potential for a likely significant effect on protected European sites. This constitutes Stage 1 as set out under paragraph 1.4 above. Consideration is given to the characteristics and location of the protected sites. The relevant sections are considered within the context of the Local Plan policies from which they hang and which have themselves been subject to Habitats Regulations Assessment, as set out in section 4 above.

Table 3: Likely significant effects of the Draft Historic Environment Supplementary Planning Document

Chapter	Assessment of potential	Natura	Likely	AA
	impact on Natura 2000	2000 sites	significant	needed?
	sites	that could	effect	
		possibly be	identified	
		affected		
5. Historic Parks	Provides some general	None	None	No
and Gardens	background on Historic			
	Parks and Gardens as			
	well as detailed guidance			
	on the future			
	management of these			
	sites. This section			
	primarily relates to the management of existing			
	heritage assets and will			
	not give rise to any likely			
	significant effects.			
6. Buildings –	Sets out the 4 key	None	None	No
General	principles to be			
Principles	considered when			
	undertaking works to			
	historic buildings. This			
	primarily relates to the			
	management of existing heritage assets and will			
	not give rise to any likely			
	significant effects.			
7. Sustainable	Contains detailed	None	None	No
Energy and	guidance about how			
Construction	domestic renewable			
and the Historic	energy schemes can be			
Environment	successfully applied to			
	historic buildings and			
	information about the			
	related issues of			
	rainwater harvesting and flood protection. This			
	chapter also includes			
	information relating to			
	the consideration of			
	heritage impacts in large			
	scale energy projects.			

Chapter	Assessment of potential	Natura	Likely	AA
	impact on Natura 2000	2000 sites	significant	needed?
	sites	that could	effect	
		possibly be	identified	
		affected		
	This primarily relates to the management of existing heritage assets and will not give rise to any likely significant effects.			
8. Extending an Historic Building	Detailed guidance setting out how to protect the significance of a heritage asset when extension or alteration is proposed. This relates to the management of existing heritage assets and will not give rise to any likely significant effects.	None	None	No
9. The Setting of Historic Buildings	Guidance on development that may affect the setting of a historic building, including garages, cart lodges, sheds, home offices and annexes. This primarily relates to the management of existing heritage assets and will not give rise to any likely significant effects.	None	None	No
10. Windows, Doors and Porches	Detailed guidance on the repair and replacement of windows, doors and porches within historic buildings. This relates to the management of existing heritage assets and will not give rise to any likely significant effects.	None	None	No
11. Conversion of Historic Buildings in the	Provides guidance on the conversion of rural buildings, particularly	None	None	No

Chapter	Assessment of potential	Natura	Likely	AA
	impact on Natura 2000	2000 sites	significant	needed?
	sites	that could	effect	
		possibly be	identified	
		affected		
Countryside for Residential Use	agricultural ones, to residential use. The guidance within this section could also apply to change of use to non-residential uses. The principles set out in this section seek to limit the impact of such conversions on the value and character of the heritage asset. This section will not give rise to any likely significant	anecteu		
	effects.			
12. Lighting, security and satellite communications apparatus	Guidance for the installation of new lighting, security and satellite communication equipment on historic buildings. This guidance relates to the management of existing heritage assets and will not give rise to any likely significant effects.	None	None	No
13. Shopfronts and Signage	Guidance on signage affecting historic buildings and alterations to historic shopfronts. This includes detailed guidance on the individual elements that make up a shopfront. This relates to the management of existing heritage assets and will not give rise to any likely significant effects.	None	None	No
14. Demolition	Sets out guidance on the demolition, or partial	None	None	No

Chapter	Assessment of potential	Natura	Likely	AA
-	impact on Natura 2000	2000 sites	significant	needed?
	sites	that could	effect	
	51665	possibly be	identified	
		•	lucillileu	
		affected		
	demolition of heritage			
	assets. This relates to the			
	management of existing			
	heritage assets and will			
	not give rise to any likely			
1E Donairs and	significant effects. Advice on what should	None	None	No
15. Repairs and Maintenance	be considered when	None	None	INO
ivialiteilalice	repairing or altering a			
	historic building. This			
	relates to the			
	management of existing			
	heritage assets and will			
	not give rise to any likely			
	significant effects.			
16. Pipework	Detailed guidance on	None	None	No
and Services	specific issues associated			
	with pipework and			
	services in historic			
	buildings. This relates to			
	the management of			
	existing heritage assets			
	and will not give rise to			
	any likely significant			
	effects.			
17. Chimneys	Detailed guidance on	None	None	No
	specific issues associated			
	with chimneys on			
	historic buildings. This			
	relates to the			
	management of existing			
	heritage assets and will not give rise to any likely			
	significant effects.			
	signinicant enects.			

7. Summary and conclusions

- 7.1 The Historic Environment Supplementary Planning Document (SPD) provides additional guidance to inform the determination of planning applications alongside the Waveney and Suffolk Coastal Local Plans. The SPD provides further guidance and advice concerning the conservation and enhancement of the historic environment. The guidance contained in the draft SPD will assist in the implementation of Local Plan and Neighbourhood Plan policies for East Suffolk relating to the historic environment. The SPD, when adopted, will be a material consideration in the determining of applications for planning permission and Listed Building Consent.
- 7.2 Implementation of the Historic Environment Supplementary Planning Document will not lead to likely significant effects on protected European sites.

Signed: D. Road

Dated: 02 December 2020

Desi Reed
Planning Policy and Delivery Manager
East Suffolk Council

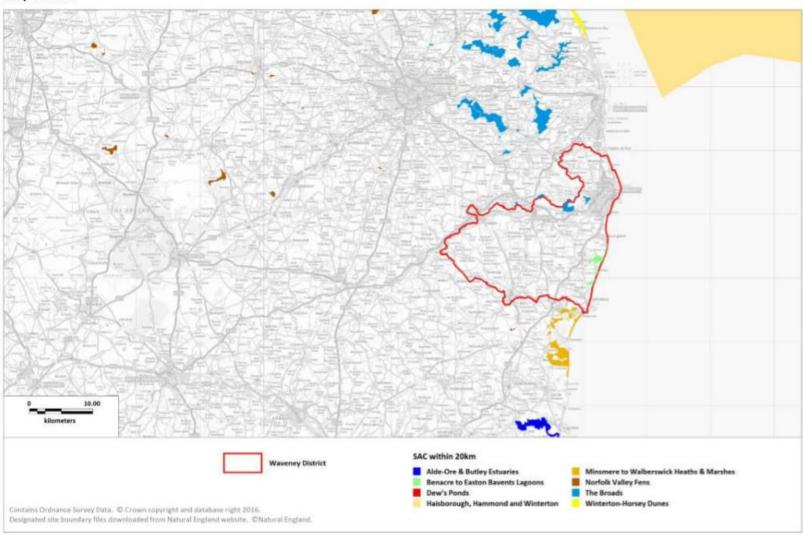
Appendix 1: Sources of background information

- East Suffolk Council Suffolk Coastal Local Plan (September 2020)
- East Suffolk Council Waveney Local Plan (March 2019)
- Habitats Regulations Assessment for the Suffolk Coastal Local Plan at Final Draft Plan stage (incorporating Main Modifications) (May 2020)
- The Habitats Regulations Assessment of the Waveney Local Plan (December 2018)

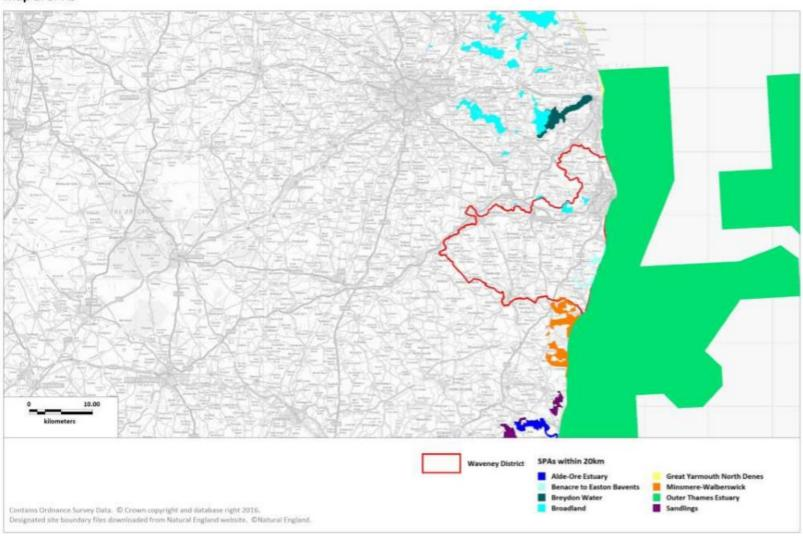
Appendix 2: Locations of European protected sites

European protected sites within 20km of the East Suffolk Council- Waveney Local Plan Area

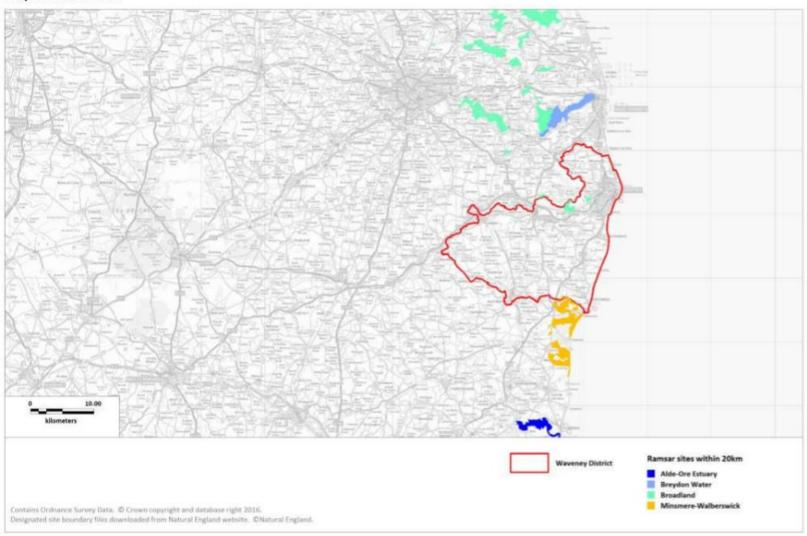
Map 1: SACs



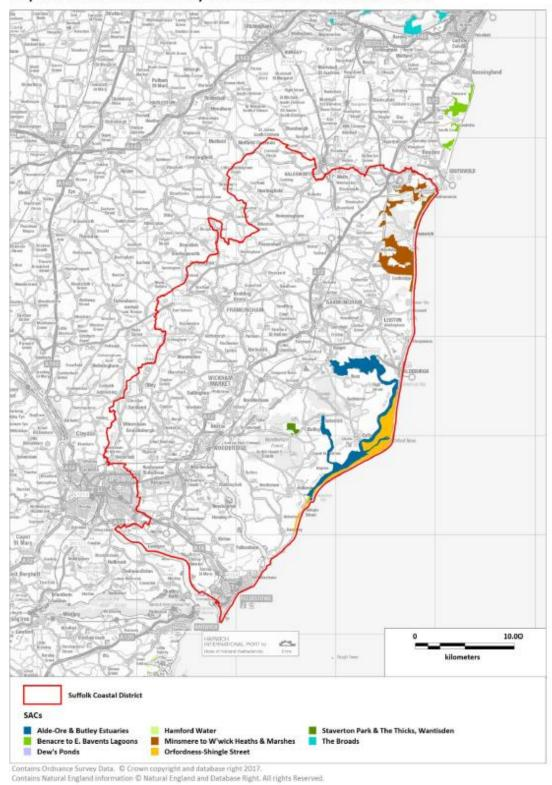
Map 2: SPAs



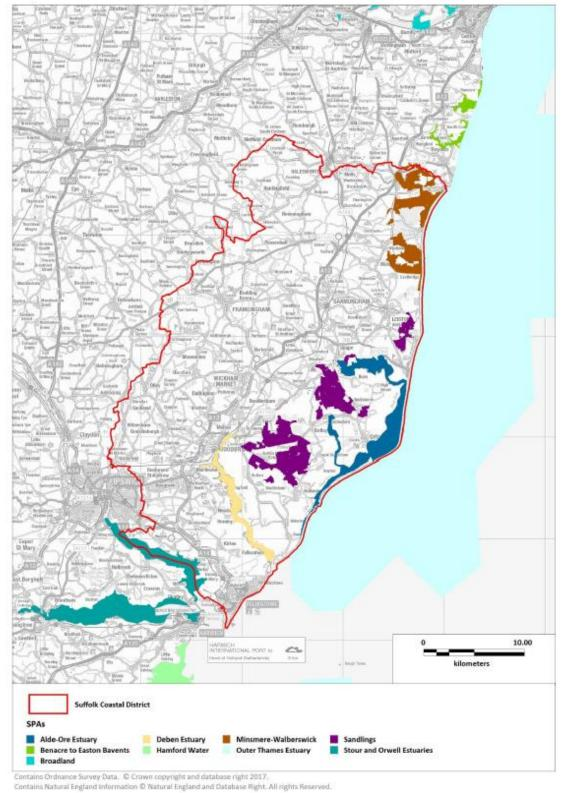
Map 3: Ramsar Sites



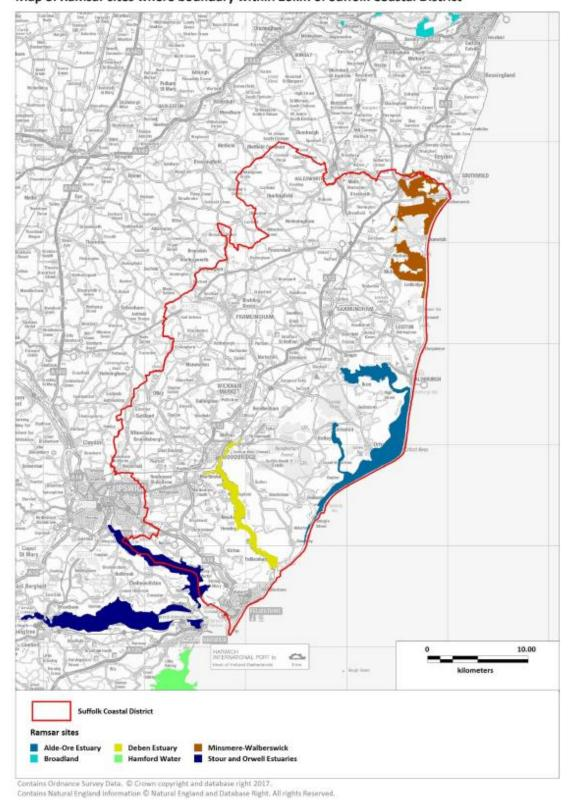
European protected sites within 20km of the East Suffolk Council- Suffolk Coastal Local Plan Area



Map 1: SAC sites where boundary within 20km of Suffolk Coastal District



Map 2: SPA sites where boundary within 20km of Suffolk Coastal District



Map 3: Ramsar sites where boundary within 20km of Suffolk Coastal District

Appendix 3: Relevant European protected sites

Name	Qualifying features	Conservation Objectives	Pressure and threats (as summarised in the Habitats Regulations Assessment for the Suffolk Coastal Local Plan at Final Draft Plan Stage (December 2018)
Special Areas of Conserva	tion		
Alde-Ore and Butley Estuaries	H1130:Estuaries H1140: Mudflats and sandflats not covered by seawater at low tide; Intertidal mudflats and sandflats H1330: Atlantic salt meadows	Ensure that the integrity of the site is maintained or restored as appropriate, and ensure that the site contributes to achieving the Favourable Conservation Status of its Qualifying Features by maintaining or restoring: The extent and distribution of qualifying natural habitats; The structure and function (including typical species) of qualifying natural habitats; The supporting processes on which qualifying natural habitats rely.	species distributions, invasive species, air pollution, fisheries (commercial marine and estuarine) (Alde-Ore and Butley Estuaries SAC and
Benacre to Easton Bavents Lagoons	H1150# Coastal lagoons, A195(B) Sterna albifrons: Little tern A021(B) Botaurus stellaris: Great bittern A081(B) Circus aeruginosus: Eurasian marsh harrier	Ensure that the integrity of the site is maintained or restored as appropriate, and ensure that the site contributes to achieving the Favourable Conservation Status of its Qualifying Features, by maintaining or restoring; The extent and distribution of qualifying natural habitats,	Public access/disturbance, water pollution, physical modification, changes in species distributions, fisheries (marine and estuarine).

		The structure and function (including typical species) of qualifying natural habitats, and, The supporting processes on which qualifying natural habitats rely.	
Dew's Ponds	S1166 Triturus cristatus: Great crested newt		None identified
Minsmere to Walberswick Heaths and Marshes	H4030 European dry heaths H1210 Annual vegetation of drift lines H1220 Perennial vegetation of stony banks A052(B) Anas crecca: Eurasian teal A021(B) Botaurus stellaris: Great bittern A081(B) Circus aeruginosus: Eurasian marsh harrier	and ensure that the site contributes to achieving the Favourable Conservation Status of its Qualifying Features, by maintaining or restoring;	Coastal squeeze, public access/disturbance, changes in species distributions, invasive species, inappropriate pest control, air pollution, water pollution, deer, fisheries (commercial marine and estuarine)

	A082(NB) Circus cyaneus: Hen harrier A224(B) Caprimulgus europaeus: European nightjar A056(B) Anas clypeata: Northern shoveler A056(NB) Anas clypeata: Northern shoveler A051(B) Anas strepera: Gadwall A051(NB) Anas strepera: Gadwall A132(B) Recurvirostra avosetta: Pied avocet A195(B) Sterna albifrons: Little tern A394(NB) Anser albifrons albifrons: Greater white-fronted	The supporting processes on which	
Orfordness – Shingle Street	goose H1150: Coastal Lagoons H1210: Annual vegetation of drift lines H1220: Perennial vegetation of stony banks; Coastal shingle vegetation outside the reach of waves	and ensure that the site contributes to achieving the Favourable Conservation Status of its Qualifying Features by	Not identified in Suffolk Coastal Final Draft Local Plan HRA.

Charles Bad and The	HOADO OLI ARIANISIA AND	Encoded the Constant of the State State	Maria di La Caracteria de la Caracteria
Staverton Park and The	H9190: Old acidophilous oak	, ·	Woodland management, disease,
Thicks, Wantisden	woods with Quercus robur on	maintained or restored as appropriate,	atmospheric pollution.
	sandy plains; Dry oak-dominated	and ensure that the site contributes to	
	woodland.	achieving the Favourable Conservation	
		Status of its Qualifying Features by	
		maintaining or restoring:	
		The extent and distribution of qualifying	
		natural habitats;	
		The structure and function (including	
		typical species) of qualifying natural	
		habitats; and	
		The supporting processes on which	
		qualifying natural habitats rely.	
The Broads	H7210# Calcareous fens with	Ensure that the integrity of the site is	Water pollution, climate change, invasive
	Cladium mariscus and species of	maintained or restored as appropriate,	species, siltation, inappropriate water
	the Caricion davallianae	and ensure that the site contributes to	levels, hydrological changes, water
	S1016 Vertigo moulinsiana:	achieving the Favourable Conservation	abstraction, change in land management,
	Desmoulin`s whorl snail	Status of its Qualifying Features, by	inappropriate ditch management,
	H7230 Alkaline fens	maintaining or restoring;	inappropriate scrub control, changes in
	H6410 Molinia meadows on	The extent and distribution of qualifying	species distributions, public
	calcareous, peaty or clayey-silt-	natural habitats and habitats of qualifying	access/disturbance, undergrazing,
	laden soils (Molinion caeruleae)	species,	drainage, direct impact from 3rd party
	H91E0# Alluvial forests with Alnus	The structure and function (including	
	glutinosa and Fraxinus excelsior	typical species) of qualifying natural	
	(Alno-Padion, Alnion incanae,	habitats,	
	Salicion albae)	The structure and function of the habitats	
	H7140 Transition mires and	of qualifying species,	
	quaking bogs	The supporting processes on which	
	_	qualifying natural habitats and the	
		habitats of qualifying species rely,	

	H3140 Hard oligo-mesotrophic waters with benthic vegetation of Chara spp H3150 Natural eutrophic lakes with Magnopotamion or Hydrocharition-type vegetation S1355 Lutra lutra: Otter S1903 Liparis loeselii: Fen orchid S4056 Anisus vorticulus: Little ramshorn whirlpool snail		
Alde-Ore Estuary (also Ramsar site)	A081: Eurasian marsh harrier (breeding) A132: Pied avocet (non-breeding) A132: Pied avocet (breeding) A151: Ruff (non-breeding) A162: Common redshank (non-breeding) A183: Lesser black-backed gull (breeding) A191: Sandwich tern (breeding) A195: Little tern (breeding)	Ensure that the integrity of the site is maintained or restored as appropriate, and ensure that the site contributes to achieving the aims of the Wild Birds Directive, by maintaining or restoring: The extent and distribution of the habitats of the qualifying features; The structure and function of the habitats of the qualifying features; The supporting processes on which the habitats of the qualifying features rely; The population of each of the qualifying features; and The distribution of the qualifying features within the site.	Hydrological changes, public access/disturbance, inappropriate coastal management, coastal squeeze, inappropriate pest control, changes in species distributions, invasive species, air pollution, fisheries (commercial marine and estuarine) (Alde-Ore and Butley Estuaries SAC and Alde-Ore SPA)
Benacre to Easton Bavents	H1150# Coastal lagoons, A195(B) Sterna albifrons: Little tern	Ensure that the integrity of the site is maintained or restored as appropriate, and ensure that the site contributes to	Public access/disturbance, water pollution, physical modification, changes

	A021(B) Botaurus stellaris: Great		in species distributions, fisheries (marine
	bittern	Directive, by maintaining or restoring;	and estuarine).
	A081(B) Circus aeruginosus:	The extent and distribution of the habitats	
	Eurasian marsh harrier	of the qualifying features,	
		The structure and function of the habitats	
		of the qualifying features,	
		The supporting processes on which the	
		habitats of the qualifying features rely,	
		The population of each of the qualifying	
		features, and,	
		The distribution of the qualifying features	
		within the site.	
Broadlands (also Ramsar	H7210# Calcareous fens with	Ensure that the integrity of the site is	Water pollution, climate change, invasive
site)	Cladium mariscus and species of	maintained or restored as appropriate,	species, siltation, inappropriate water
	the Caricion davallianae	and ensure that the site contributes to	levels, hydrological changes, water
	S1016 Vertigo moulinsiana:	achieving the Favourable Conservation	abstraction, change in land management,
	Desmoulin's whorl snail	Status of its Qualifying Features, by	inappropriate ditch management,
	H7230 Alkaline fens	maintaining or restoring;	inappropriate scrub control, changes in
	H6410 Molinia meadows on	The extent and distribution of qualifying	species distributions, public
	calcareous, peaty or clayey-silt-	natural habitats and habitats of qualifying	access/disturbance, undergrazing,
	laden soils (Molinion caeruleae)	species,	drainage, direct impact from 3rd party
	H91E0# Alluvial forests with Alnus	The structure and function (including	
	glutinosa and Fraxinus excelsior	typical species) of qualifying natural	
	(Alno-Padion, Alnion incanae,	habitats,	
	Salicion albae)	The structure and function of the habitats	
	H7140 Transition mires and	of qualifying species,	
	quaking bogs	The supporting processes on which	
	H3140 Hard oligo-mesotrophic	qualifying natural habitats and the	
	waters with benthic vegetation of	habitats of qualifying species rely,	
	Chara spp	The populations of qualifying species, and,	

	H3150 Natural eutrophic lakes with Magnopotamion or Hydrocharition-type vegetation S1355 Lutra lutra: Otter S1903 Liparis loeselii: Fen orchid S4056 Anisus vorticulus: Little ramshorn whirlpool snail	The distribution of qualifying species within the site.	
Deben Estuary (also Ramsar site)	A046a: Dark bellied brent goose (non-breeding) A132: Pied avocet (non-breeding)	Ensure that the integrity of the site is maintained or restored as appropriate, and ensure that the site contributes to achieving the aims of the Wild Birds Directive, by maintaining or restoring: The extent and distribution of the habitats of the qualifying features; The structure and function of the habitats of the qualifying features; The supporting processes on which the habitats of the qualifying features rely; The population of each of the qualifying features; and The distribution of the qualifying features within the site.	Coastal squeeze, disturbance to birds, water and air pollution.
Outer Thames Estuary	A001: Red-throated Diver (Non- breeding) A195: Common Tern (Breeding) A193: Little Tern (Breeding)	Ensure that the integrity of the site is maintained or restored as appropriate, and ensure that the site contributes to achieving the aims of the Wild Birds Directive, by maintaining or restoring: The extent and distribution of the habitats of the qualifying features;	Not identified in Suffolk Coastal Final Draft Local Plan HRA. SIP identifies fisheries.

		The structure and function of the habitats of the qualifying features; The supporting processes on which the habitats of the qualifying features rely; The population of each of the qualifying features; and The distribution of the qualifying features within the site.	
Minsmere to	H4030 European dry heaths	Ensure that the integrity of the site is	Coastal squeeze, public
Walberswick (also	H1210 Annual vegetation of drift	maintained or restored as appropriate,	access/disturbance, changes in species
Ramsar site)	lines	and ensure that the site contributes to	distributions, invasive species,
	H1220 Perennial vegetation of	achieving the aims of the Wild Birds	inappropriate pest control, air pollution,
	stony banks	Directive, by maintaining or restoring;	water pollution, deer, fisheries
	A052(B) Anas crecca: Eurasian	The extent and distribution of the habitats	(commercial marine and estuarine)
	teal	of the qualifying features,	
	A021(B) Botaurus stellaris: Great	The structure and function of the habitats	
	bittern	of the qualifying features,	
	A081(B) Circus aeruginosus: Eurasian marsh harrier	The supporting processes on which the habitats of the qualifying features rely,	
	A082(NB) Circus cyaneus: Hen	The population of each of the qualifying	
	harrier	features, and,	
	A224(B) Caprimulgus europaeus:	The distribution of the qualifying features	
	European nightjar	within the site.	
	A056(B) Anas clypeata: Northern		
	shoveler		
	A056(NB) Anas clypeata:		
	Northern shoveler		
	A051(B) Anas strepera: Gadwall		
	A051(NB) Anas strepera: Gadwall		

	A132(B) Recurvirostra avosetta: Pied avocet A195(B) Sterna albifrons: Little tern A394(NB) Anser albifrons albifrons: Greater white-fronted goose		
Outer Thames Estuary	A001 (W) Gavia stellate Red- throated Diver A195 (B) Sterna hirundo Common Tern A193 (B) Sternula albifrons Little Tern	Ensure that the integrity of the site is maintained or restored as appropriate, and ensure that the site contributes to achieving the aims of the Wild Birds Directive, by maintaining or restoring; The extent and distribution of the habitats of the qualifying features, The structure and function of the habitats of the qualifying features, The supporting processes on which the habitats of the qualifying features rely, The population of each of the qualifying features, and, The distribution of the qualifying features within the site.	Not identified in Suffolk Coastal Final Draft Local Plan HRA. SIP identifies fisheries.
Sandlings	A224: European nightjar (breeding) A246: Woodlark (breeding)	Ensure that the integrity of the site is maintained or restored as appropriate, and ensure that the site contributes to achieving the aims of the Wild Birds Directive, by maintaining or restoring: The extent and distribution of the habitats of the qualifying features;	Changes in species distributions, inappropriate scrub control, deer, air pollution, public access/disturbance.

		The structure and function of the habitats of the qualifying features; The supporting processes on which the habitats of the qualifying features rely; The population of each of the qualifying features; and The distribution of the qualifying features within the site.	
Stour and Orwell Estuaries (also Ramsar site)	A046a: Dark bellied brent goose (non-breeding) A054: Northern pintail (non-breeding) A132: Pied avocet (non-breeding) A141: Grey plover (non-breeding) A143: Red knot (non-breeding) A149: Dunlin (non-breeding) A156: Black-tailed godwit (non-breeding) A162: Common redshank (non-breeding) Waterbird assemblage	maintained or restored as appropriate, and ensure that the site contributes to achieving the aims of the Wild Birds Directive, by maintaining or restoring: The extent and distribution of the habitats of the qualifying features; The structure and function of the habitats	Coastal squeeze, disturbance to birds, air pollution and new development.

Appendix 4: Natural England Consultation Response

Date: 27 October 2020 Our ref: 331792

Ian Johns

East Suffolk Council

BY EMAIL ONLY



Crewe Busin Electra Way

T 0300 060 3900

Dear Mr Johns

Historic Environment Supplementary Planning Document (SPD) - SEA and HRA Screening

Thank you for your consultation on the above dated and received by Natural England on 23 October

Natural England is a non-departmental public body. Our statutory purpose is to ensure that the natural environment is conserved, enhanced, and managed for the benefit of present and future generations, thereby contributing to sustainable development.

Natural England has no comments to make in regards to the Historic Environment Supplementary Planning Document (SPD). Based on the plans submitted, Natural England agrees with the conclusion of both the Habitats Regulations Assessment Screening Statement and the Strategic Environmental Assessment Screening Opinion and has no objection to the proposed plans.

The lack of comment from Natural England should not be interpreted as a statement that there are no impacts on the natural environment. Other bodies and individuals may wish to make comments that might help the Local Planning Authority (LPA) to fully take account of any environmental risks and opportunities relating to this document.

Should the proposal be amended in a way which significantly affects its impact on the natural environment, then in accordance with Section 4 of the Natural Environment and Rural Communities Act 2006, please consult Natural England again.

We really value your feedback to help us improve the service we offer. We have attached a feedback form to this letter and welcome any comments you might have about our service.

Yours sincerely Dawn Kinrade Consultations Team