DC/20/0160/FUL

Erection of a two-storey Public House on the site of an old GP practice which has been demolished.

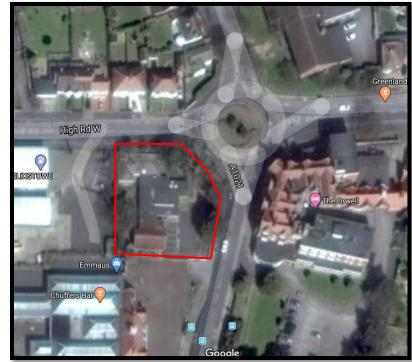
201 Hamilton Road, Felixstowe, IP11 7DT



Planning Advisory Panel – 21 April 2020

Site Location Plan





Google Streetview Link

https://www.google.com/maps/@51.9676177,1.3530084,3a,75y,220 .18h,94.74t/data=!3m7!1e1!3m5!1sjHdPuZx3aH78OlTbyqz9SQ!2e0! 6s%2F%2Fgeo1.ggpht.com%2Fcbk%3Fpanoid%3DjHdPuZx3aH78 OlTbyqz9SQ%26output%3Dthumbnail%26cb_client%3Dmaps_sv. tactile.gps%26thumb%3D2%26w%3D203%26h%3D100%26yaw% 3D6.363442%26pitch%3D0%26thumbfov%3D100!7i13312!8i6656

Photographs – towards the roundabout



Photographs – looking back towards Hamilton Road



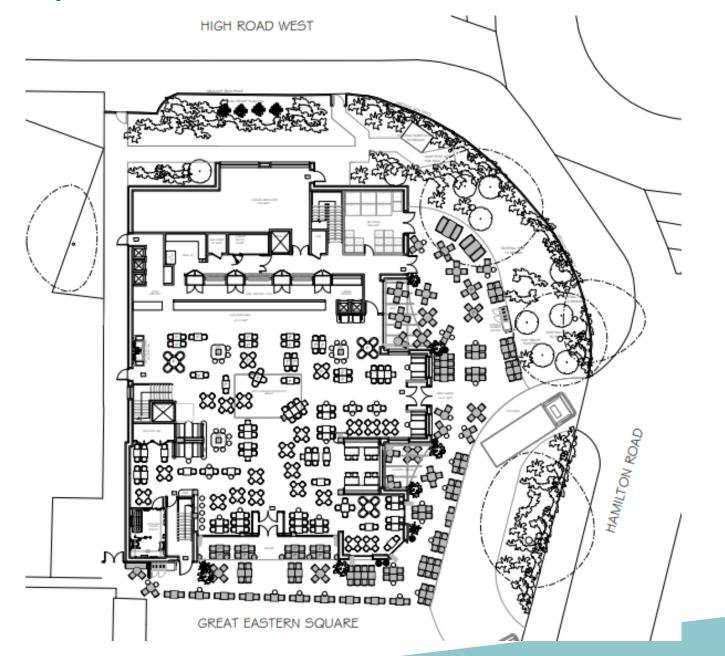
Photographs – from Roundabout looking towards High Road West Garage



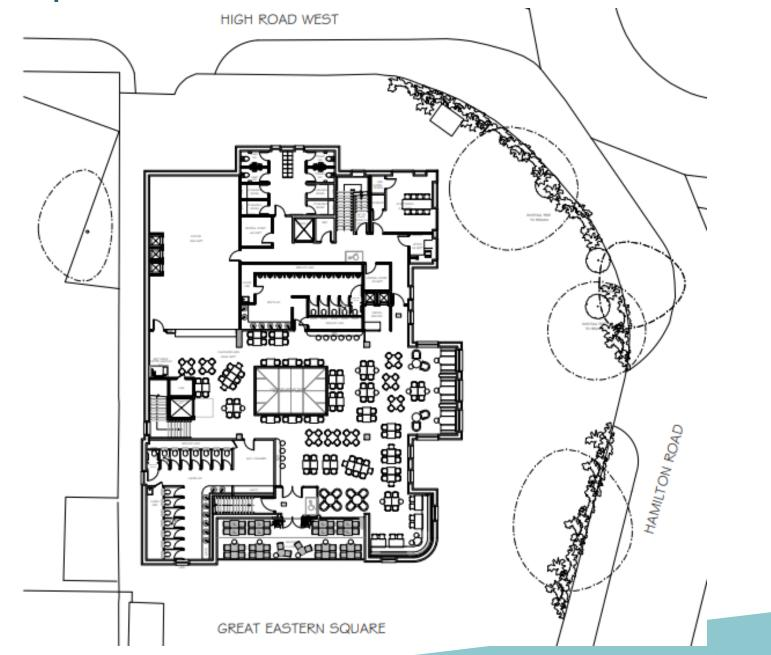
Photographs – High Road West looking towards the Orwell Hotel



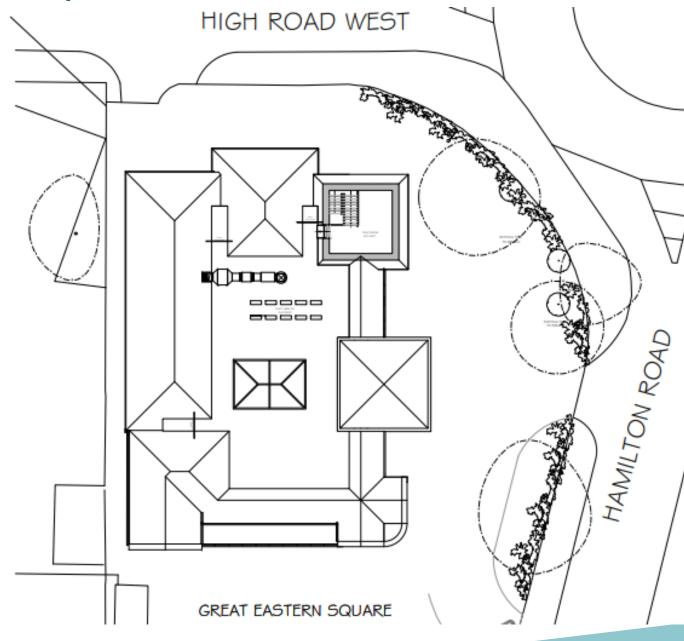
Proposed Ground-Floor Plan




Proposed First-Floor Plan



Proposed Second-Floor Plan (Plant Room)



Superseded Elevations (for reference)

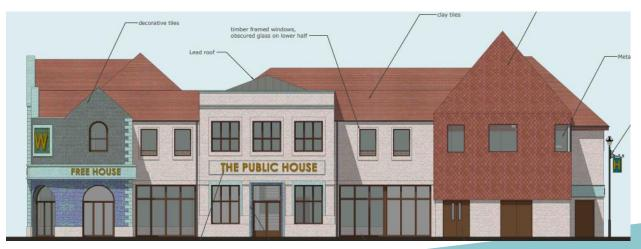


South Elevation






West Elevation



East Elevation

Proposed Elevations (following amendments as outlined in report)






West Elevation

South Elevation





East Elevation

North Elevation

Previously approved scheme – DC/14/1658/FUL



Recommendation

Refuse, for reasons set out in the report