

# Habitats Regulations Assessment Screening Statement

Custom and Self-Build Housing Supplementary Planning Document

August 2023

## Contents

1.	Introduction	1
2.	Protected sites covered by this report	3
3.	Custom and Self-Build Housing Supplementary Planning Document	4
4.	Other Plans and Projects	5
5.	Assessment of likely significant effects of the Draft Custom and Self-Build	
Ηοι	using Supplementary Planning Document (SPD) on Habitat sites	7
6.	Summary and conclusions	14
App	pendix 1: Sources of background information	15
App	pendix 2: Locations of Habitat sites	16
Hab	oitat sites within 20km of the East Suffolk Council- Waveney Local Plan Area	16
Hab	pitat sites within 20km of the East Suffolk Council- Suffolk Coastal Local Plan A	rea
		20
App	pendix 3: Relevant Habitat sites	24
App	pendix 4: Natural England Consultation Response	37

#### 1. Introduction

- 1.1 The Conservation of Habitats and Species Regulations (2017) (as amended) provide protection for sites that are of exceptional importance in respect of rare, endangered or vulnerable natural habitats and species. The network consists of Special Areas of Conservation (SACs) and Special Protection Areas (SPAs). Both types can also be referred to as European Sites. The National Planning Policy Framework (NPPF) states that Ramsar sites should be afforded the same level of protection and refers to SACs, SPAs and Ramsar sites as 'Habitat Sites'.
- 1.2 The requirement to undertake Habitats Regulation Assessment (HRA) of plans and projects is set out in the Conservation of Habitats and Species Regulations (2017) (as amended).
- 1.3 Regulation 105 of the Conservation of Habitats and Species Regulations (2017) states:

'Where a land use plan:

- (a) Is likely to have a significant effect on a European site or a European offshore marine site (either alone or in combination with other plans or projects), and
- (b) Is not directly connected with or necessary to the management of the site, The plan-making authority for that plan must, before the plan is given effect, make an appropriate assessment of the implications for the site in view of that site's conservation objectives.'
- 1.4 The HRA is therefore undertaken in stages and should conclude whether or not a proposal or policy would adversely affect the integrity of any sites.
  - Stage 1: Determining whether a plan is likely to have a significant effect on a European site. This needs to take account of the likely impacts in combination with other relevant plans and projects. This assessment should be made using the precautionary principle. The screening assessment must reflect the outcomes of the 2018 judgement of the Court of Justice of the European

Union<sup>1</sup>, which has ruled that where mitigation is necessary this must be identified through an Appropriate Assessment.

Stage 2: Carrying out Appropriate Assessment and ascertaining the effect on site integrity. The effects of the plan on the conservation objectives of sites should be assessed, to ascertain whether the plan has an adverse effect on the integrity of a European site.

Stage 3: Identifying mitigation measures and alternative solutions. The aim of this stage is to find ways of avoiding or significantly reducing adverse impacts, so that site integrity is no longer at risk. If there are still likely to be negative impacts, the option should be dropped, unless exceptionally it can be justified by imperative reasons of overriding public interest.

- 1.5 The draft Custom and Self-Build Housing Supplementary Planning Document (SPD) is being produced by East Suffolk Council. The SPD will apply to the whole of the East Suffolk Council area, outside of the Broads. This report considers whether there are likely to be significant effects on protected Habitat sites and where a full Appropriate Assessment may be required.
- 1.6 East Suffolk (outside of the Broads) is covered by two Local Plans, the East Suffolk Council Suffolk Coastal Local Plan adopted September 2020 and the East Suffolk Council Waveney Local Plan adopted March 2019.
- 1.7 Both Local Plans were subject to Habitats Regulations Assessment as part of their production. Where screening identified a likely significant effect, Appropriate Assessment was undertaken and the mitigation measures identified were incorporated within the Plans, resulting in conclusions that the plans will not lead to any adverse effects on Habitat sites within and in the vicinity of the (then) Suffolk Coastal and Waveney Districts. Both Appropriate Assessments identified recreational disturbance particularly from dog walkers as a significant effect. The Council has subsequently produced a Recreational Avoidance and Mitigation Strategy and requires payment towards mitigation from residential developments within 13km of the protected Habitat sites.

<sup>&</sup>lt;sup>1</sup> C-323/17 – People over Wind, Peter Sweetman v Coillte Teoranta

#### 2. Protected sites covered by this report

2.1 Sites included in this assessment are listed in Table 1. This includes all sites that are within 20km of East Suffolk. The locations of the sites are shown on maps in Appendix 2 and the Qualifying Features and Conservation Objectives of the sites are contained in Appendix 3, along with a summary of the pressures and threats as documented in the Appropriate Assessments for the Local Plans.

**Table 1: Relevant Habitat sites** 

Name
Alde-Ore and Butley Estuaries SAC,
Alde-Ore Estuary SPA, Ramsar
Benacre to Easton Bavents SPA
Benacre to Easton Bavents Lagoons SAC
Breydon Water SPA, Ramsar
Broadland SPA, Ramsar
Deben Estuary SPA, Ramsar
Dew's Ponds SAC
Great Yarmouth North Denes SPA
Haisborough, Hammond and Winterton SAC
Minsmere to Walberswick Heaths & Marshes SAC
Minsmere – Walberswick SPA, Ramsar
Norfolk Valley Fens SAC
Outer Thames Estuary SPA
Orfordness – Shingle Street SAC
Sandlings SPA
Southern North Sea SAC
Staverton Park and The Thicks, Wantisden SAC
Stour and Orwell Estuaries SPA, Ramsar
The Broads SAC
Winterton-Horsey Dunes SAC

## 3. Custom and Self-Build Housing Supplementary Planning Document

- 3.1 This HRA report reviews the draft Custom and Self-Build Housing Supplementary Planning Document (SPD).
- The draft Custom and Self-Build SPD provides information and advice to inform the consideration of planning applications that include custom and self-build housing. The guidance contained in the draft SPD will assist in the implementation of Local Plan and Neighbourhood Plan policies for East Suffolk. The SPD, when adopted, will be a material consideration in the determination of applications for planning permission. The SPD does not cover parts of East Suffolk that are within the Broads, for which the Broads Authority is the local planning authority.
- 3.3 The introduction to the SPD explains the policy context and purpose of the SPD, also included within this section is information about the Custom and Self-Build Register (national and local). This section is descriptive and has therefore not been included in the screening table in section 5 of this report. The SPD will also contain information on a number of case studies of custom and self-build housing good practice. Again, as this section is descriptive, it has not been included in the screening table in section 5 of this report.
- 3.4 Other chapters in the SPD provide detailed guidance on the different aspects of custom and self-build. These chapters cover a number of aspects and considerations, including: the definition of custom and self-build, Community Infrastructure Levy, affordable custom and self-build, design codes, plot passports, phasing, marketing, servicing, and neighborhood planning/community led-housing.
- 3.5 The SPD also includes further guidance for those making planning applications and or/ securing planning permission, this guidance is contained in a number of appendices, alongside a glossary. These provide additional detail to support the main body of the SPD but do not in themselves introduce any new requirements and have therefore not been included in the screening table in section 5 of this report.

#### 4. Other Plans and Projects

- 4.1 Regulation 105 of the Habitats Regulations requires consideration to be given to whether a Plan will have an effect either alone or in combination with other plans or projects.
- 4.2 As noted in the introduction, the other key plans are the Local Plans. The Local Plans set out the broad scale and distribution of development across the area of East Suffolk formerly covered by Suffolk Coastal District and Waveney District.
- 4.3 The draft Custom and Self-Build Supplementary Planning Document (SPD) adds specific detail to two policies within the Suffolk Coastal Local Plan and the Waveney Local Plan:

#### **Suffolk Coastal Local Plan:**

• SCLP5.9 (Self Build and Custom Build Housing)

#### **Waveney Local Plan**

• WLP8.3 (Self Build and Custom Build)

Other Local Plan policies such as SCLP5.4 (Housing in Clusters in the Countryside) and WLP8.7 (Small Scale Residential Development in the Countryside) also provide opportunities for custom or self-build housing.

- 4.4 A screening process considered each policy in the Suffolk Coastal and Waveney Local Plans and concluded whether significant effects were likely and if Appropriate Assessment was therefore needed. The Appropriate Assessments of the Suffolk Coastal and Waveney Local Plans considered the following themes:
  - Recreation pressure,
  - Air quality and traffic emissions,
  - Biodiversity net gain,
  - Urbanisation,
  - Water quality, resources and treatment, and
  - Flood risk and coastal erosion.
- 4.5 Mitigation measures were identified within the Appropriate Assessments and incorporated within both Local Plans, resulting in a conclusion that neither plan

Habitats Regulations Assessment Screening Statement Custom and Self-Build Housing SPD— August 2023

would lead to any adverse effects on Habitat sites within and in the vicinity of the (then) Suffolk Coastal and Waveney Districts.

- 5. Assessment of likely significant effects of the Draft Custom and Self-Build Housing Supplementary Planning Document (SPD) on Habitat sites
- 5.1 Table 3 below considers each relevant section of the draft Custom and Self-Build Housing Supplementary Planning Document (SPD) in relation to whether there is potential for a likely significant effect on protected Habitat sites. This constitutes Stage 1 as set out under paragraph 1.4 above. Consideration is given to the characteristics and location of the protected sites. The relevant sections are considered within the context of the Local Plan policies from which they hang and which have themselves been subject to Habitats Regulations Assessment, as set out in section 4 above.

Table 3: Likely significant effects of the Draft Custom and Self-Build Housing Supplementary Planning Document

Chapter	Assessment of potential impact on Habitat	Habitat sites that	Likely significant	AA needed?
	sites	could possibly be	effect identified	
		affected		
What is Custom and Self-Build Housing?	This chapter set out the legislative background to custom and self-build housing and defines many of the terms associated with this type of development. The chapter clarifies the requirements for custom and self-build housing. The guidance contained here does not in itself promote new development beyond what is required by Local Plan policy and will therefore not lead to likely significant effects on Habitat Sites.	None	None	No
Community Infrastructure Levy	This chapter clarifies the Community Infrastructure Levy (CIL) requirements associated with custom and self-build housing and explains that the CIL Regulations 2010 (as amended) provide for a CIL exemption for self-build housing.  The chapter provides further detail for those applying for a CIL self-build exemption. The guidance contained here does not in itself promote new	None	None	No

Chapter	Assessment of potential impact on Habitat	Habitat sites that	Likely significant	AA needed?
	sites	could possibly be	effect identified	
		affected		
	development beyond what is required by			
	Local Plan policy and will therefore not lead			
	to likely significant effects on Habitat Sites.			
Affordable Custom and Self-	This chapter explains that custom and self-	None	None	No
Build	build housing proposals will be required to			
	deliver a policy compliant affordable			
	housing mix, as set out in policies SCLP5.10			
	(Affordable Housing on Residential			
	Developments) and WLP8.2 (Affordable			
	Housing), including the Government's			
	requirement for 25% of affordable housing			
	to be First Homes. The chapter provides			
	further, more detailed, guidance relating to			
	the Council's expectations when schemes			
	trigger the affordable housing requirement.			
	The guidance in this chapter does not in			
	itself promote new development beyond			
	what is required by Local Plan policy and			
	will therefore not lead to likely significant			
	effects on Habitat Sites.			
Design Codes	This chapter explains that the Council will	None	None	No
	require a design code to be agreed for			
	developments that include 5 or more			

Chapter	Assessment of potential impact on Habitat	Habitat sites that	Likely significant	AA needed?
	sites	could possibly be	effect identified	
		affected		
	custom and self-build homes and provides			
	more detailed advice for applicants who will need to comply with this requirement.			
	The guidance in this chapter does not in itself promote new development beyond what is required by Local Plan policy and will therefore not lead to likely significant			
Plot Passports	effects on Habitat Sites.  This chapter explains what plot passports are and what basic information should be provided within them, which includes:  - Plot location, - Plot size and shape, - Any design and development parameters established in the design code (if any), - Likely ground conditions, - Location of servicing connection, - CIL exemption, and	None	None	No
	<ul> <li>Plot price.</li> <li>The guidance aims to support the preparation and consideration of</li> </ul>			

Chapter	Assessment of potential impact on Habitat	Habitat sites that	Likely significant	AA needed?
	sites	could possibly be	effect identified	
		affected		
	applications, and does not in itself promote new development and will therefore not lead to likely significant effects on Habitat Sites.			
Phasing	This chapter sets out the Council's expectations regarding the phasing of the delivery of custom and self-build housing, including when a phasing plan will be required.	None	None	No
	The guidance aims to support the preparation and consideration of applications and does not in itself promote new development and will therefore not lead to likely significant effects on Habitat Sites.			
		None	None	No

Chapter	Assessment of potential impact on Habitat	Habitat sites that	Likely significant	AA needed?
	sites	could possibly be	effect identified	
		affected		
	The guidance aims to support applicants and does not in itself promote new development and will therefore not lead to likely significant effects on Habitat Sites.			
Serviced Plots	This chapter explains the legislative requirements in relation to provision of serviced plots and clarifies that custom and self-build plots must be serviced for electricity, water, and waste water and have access to a public highway. It will also be expected that custom and self-build housing also be serviced for telecommunications.	None	None	No
	The guidance aims to support applicants and does not in itself promote new development and will therefore not lead to likely significant effects on Habitat Sites.			
		None	None	No

Chapter	Assessment of potential impact on Habitat	Habitat sites that	Likely significant	AA needed?
	sites	could possibly be	effect identified	
		affected		
	The guidance in this chapter will not in itself promote new development beyond what is required by Local Plan policy and will			
	therefore not lead to likely significant effects on Habitat Sites.			

Habitats Regulations Assessment Screening Statement Custom and Self-Build Housing SPD— August 2023

6. Summary and conclusions

6.1 The draft Custom and Self-Build Housing Supplementary Planning Document

(SPD) provides additional guidance to inform the determination of planning

applications alongside the Waveney and Suffolk Coastal Local Plans. The draft

Custom and Self-Build Housing SPD provides further guidance and advice

concerning the delivery of custom and self-build housing in East Suffolk. The guidance contained in the draft SPD will assist in the implementation of Local

Plan and Neighbourhood Plan policies for East Suffolk relating to custom and

self-build housing. The SPD, when adopted, will be a material consideration in

the determining of applications for planning permission.

6.2 Implementation of the Custom and Self-Build Housing Supplementary Planning

Document will not lead to likely significant effects on protected Habitat sites.

6.3 Natural England were consulted on a draft of this Screening Statement as

statutory nature conservation body and they agreed with the conclusions set

out above. Their response can be found in Appendix 4.

Amerilla

Signed: Dated: 22<sup>nd</sup> August 2023

Andrea McMillan
Planning Policy and Delivery Manager

East Suffolk Council

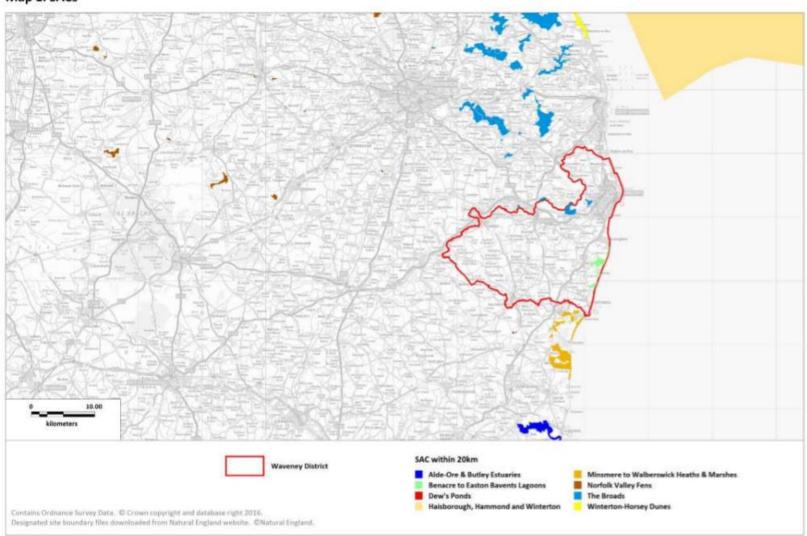
### Appendix 1: Sources of background information

- East Suffolk Council Suffolk Coastal Local Plan (September 2020)
- East Suffolk Council Waveney Local Plan (March 2019)
- Habitats Regulations Assessment for the Suffolk Coastal Local Plan at Final Draft Plan stage (incorporating Main Modifications) (May 2020)
- The Habitats Regulations Assessment of the Waveney Local Plan (December 2018)
- Habitats Regulations Assessment Recreational Disturbance Avoidance and Mitigation Strategy for Ipswich Borough, Babergh District, Mid Suffolk District and East Suffolk Councils (May 2019)

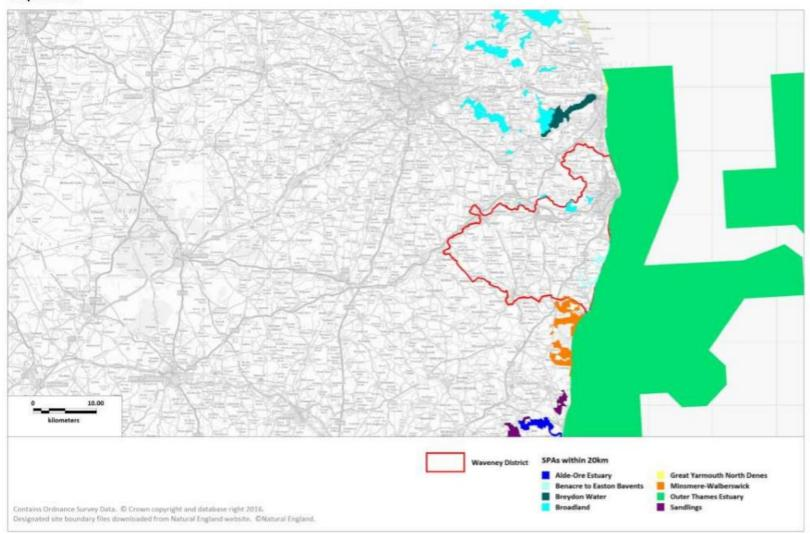
## Appendix 2: Locations of Habitat sites

Habitat sites within 20km of the East Suffolk Council-Waveney Local Plan Area

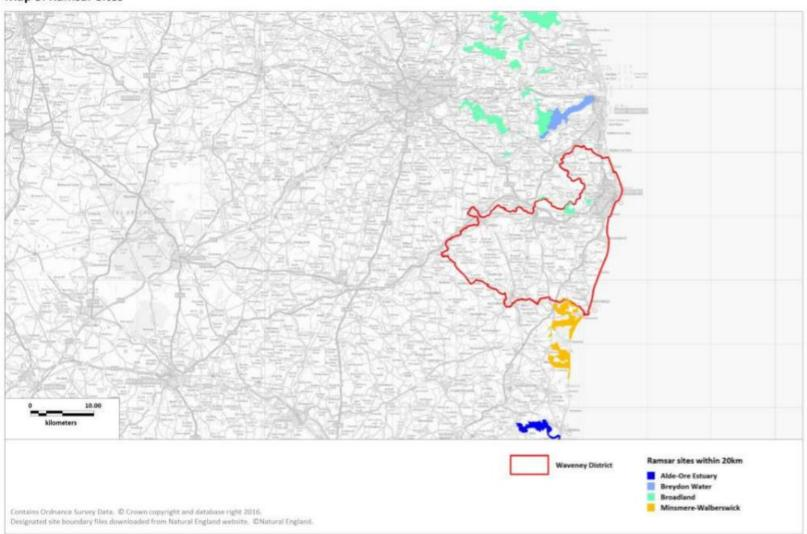
Map 1: SACs



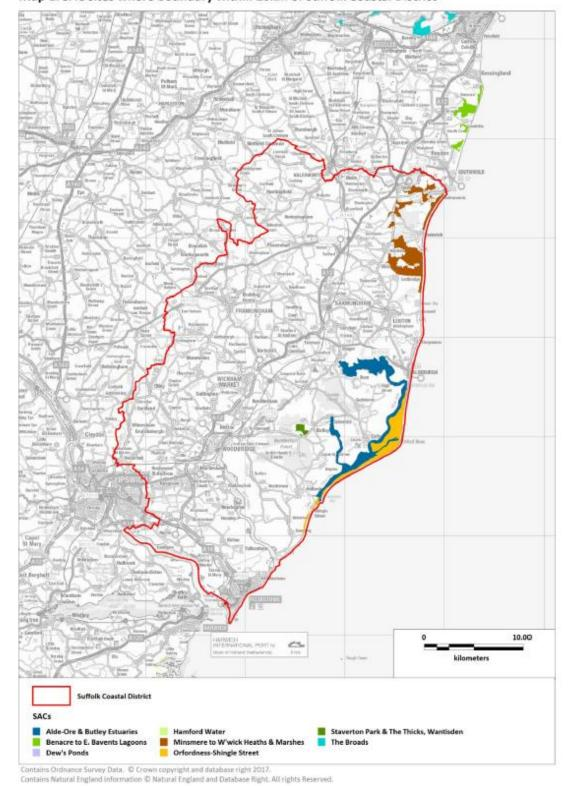
Map 2: SPAs



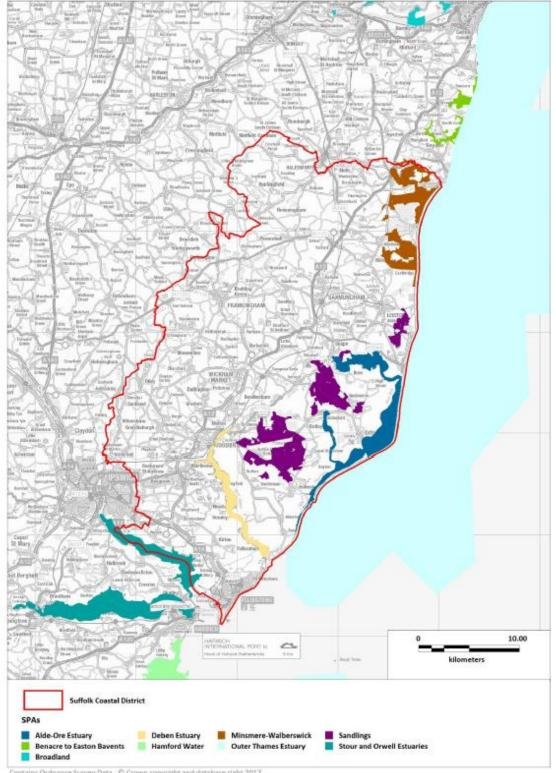
Map 3: Ramsar Sites



Habitat sites within 20km of the East Suffolk Council-Suffolk Coastal Local Plan Area

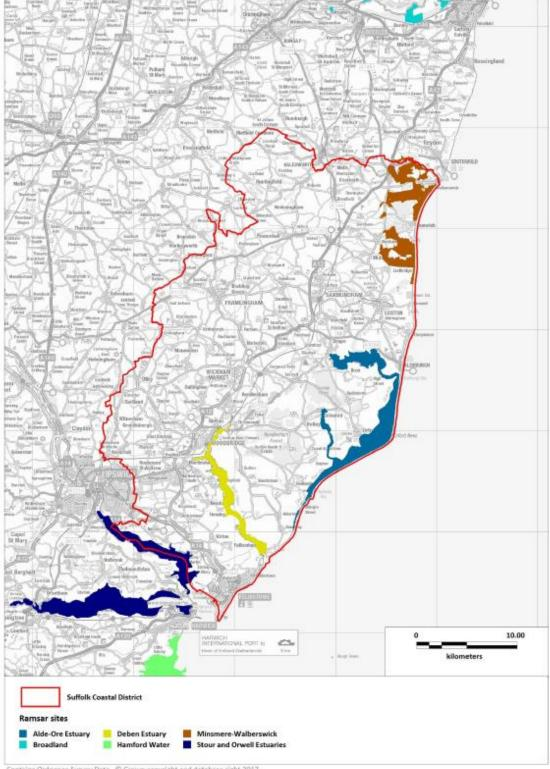


Map 1: SAC sites where boundary within 20km of Suffolk Coastal District



Map 2: SPA sites where boundary within 20km of Suffolk Coastal District

Contains Ordnance Survey Data, © Crown copyright and database right 2017,
Contains Natural England information © Natural England and Database Right, All rights Reserved.



Map 3: Ramsar sites where boundary within 20km of Suffolk Coastal District

Contains Ordnance Survey Data, © Crown copyright and database right 2017.
Contains Natural England Information © Natural England and Database Right. All rights Reserved.

## Appendix 3: Relevant Habitat sites

Name	Qualifying features	Conservation Objectives	Pressure and threats (as summarised in the Habitats Regulations Assessment for the Suffolk Coastal Local Plan at Final Draft Plan Stage (December 2018)
<b>Special Areas of Conserv</b>	vation		
Alde-Ore and Butley Estuaries	H1130: Estuaries H1140: Mudflats and sandflats not covered by seawater at low tide; Intertidal mudflats and sandflats H1330: Atlantic salt meadows	Ensure that the integrity of the site is maintained or restored as appropriate, and ensure that the site contributes to achieving the Favourable Conservation Status of its Qualifying Features by maintaining or restoring:  The extent and distribution of qualifying natural habitats;  The structure and function (including typical species) of qualifying natural habitats;  The supporting processes on which qualifying natural habitats rely.	species distributions, invasive species, air pollution, fisheries (commercial marine and estuarine) (Alde-Ore and Butley Estuaries SAC and
Benacre to Easton Bavents Lagoons	H1150# Coastal lagoons, A195(B) Sterna albifrons: Little tern A021(B) Botaurus stellaris: Great bittern A081(B) Circus aeruginosus: Eurasian marsh harrier	Ensure that the integrity of the site is maintained or restored as appropriate, and ensure that the site contributes to achieving the Favourable Conservation Status of its Qualifying Features, by maintaining or restoring;  The extent and distribution of qualifying natural habitats,	pollution, physical modification, changes in species distributions, fisheries (marine

		The structure and function (including typical species) of qualifying natural habitats, and, The supporting processes on which qualifying natural habitats rely.	
Dew's Ponds	S1166 Triturus cristatus: Great crested newt	Ensure that the integrity of the site is maintained or restored as appropriate, and ensure that the site contributes to achieving the Favourable Conservation Status of its Qualifying Features, by maintaining or restoring; The extent and distribution of the habitats of qualifying species, The structure and function of the habitats of qualifying species, The supporting processes on which the habitats of qualifying species rely, The populations of qualifying species, and, The distribution of qualifying species within the site.	None identified.
Haisborough, Hammond and Winterton	H1110 Sandbanks which are slightly covered by sea water all the time H1170 Reefs	The Conservation Objective for the Haisborough, Hammond and Winterton cSAC is to maintain the Annex I Sandbanks which are slightly covered by seawater all the time in Favourable Condition, and maintain or restore the Annex I reefs in Favourable Condition.	Feature location/extent/condition unknown, fisheries (commercial marine and estuarine)
Minsmere to Walberswick Heaths and	H4030 European dry heaths H1210 Annual vegetation of drift	Ensure that the integrity of the site is maintained or restored as appropriate,	Coastal squeeze, public access/disturbance, changes in species
Marshes	lines	and ensure that the site contributes to	distributions, invasive species,

	114222 2	1	
	H1220 Perennial vegetation of	achieving the Favourable Conservation	inappropriate pest control, air pollution,
	stony banks	Status of its Qualifying Features, by	water pollution, deer, fisheries
	A052(B) Anas crecca: Eurasian	maintaining or restoring;	(commercial marine and estuarine)
	teal	The extent and distribution of qualifying	
	A021(B) Botaurus stellaris: Great	natural habitats and habitats,	
	bittern	The structure and function (including	
	A081(B) Circus aeruginosus:	typical species) of qualifying natural	
	Eurasian marsh harrier	habitats, and,	
	A082(NB) Circus cyaneus: Hen	The supporting processes on which	
	harrier	qualifying natural habitats rely.	
	A224(B) Caprimulgus europaeus:		
	European nightjar		
	A056(B) Anas clypeata: Northern		
	shoveler		
	A056(NB) Anas clypeata:		
	Northern shoveler		
	A051(B) Anas strepera: Gadwall		
	A051(NB) Anas strepera: Gadwall		
	A132(B) Recurvirostra avosetta:		
	Pied avocet		
	A195(B) Sterna albifrons: Little		
	tern		
	A394(NB) Anser albifrons		
	albifrons: Greater white-fronted		
	goose		
Norfolk Valley Fens	H7210# Calcareous fens with	Ensure that the integrity of the site is	Inappropriate water levels, inappropriate
	Cladium mariscus and species of	maintained or restored as appropriate,	scrub control, hydrological changes, water
	the Caricion davallianae	and ensure that the site contributes to	pollution, inappropriate cutting/mowing,
	S1014 Vertigo angustior: Narrow-	achieving the Favourable Conservation	water abstraction, undergrazing,
	mouthed whorl snail	Status of its Qualifying Features, by	overgrazing, invasive species, change in
	moderica whom shan	Status S. 165 Qualitying I catalog, by	over 5, azmis, mirasive species, change in

in species
Final Draft
_

Southern North Sea	Harbour Porpoise (phocoena	To ensure that the integrity of the site is	N/A
	phocoena)	maintained and that it makes an	
		appropriate contribution to maintaining	
		Favourable Conservation Status (FCS) for	
		harbour porpoise in UK waters.	
Staverton Park and The	H9190: Old acidophilous oak	Ensure that the integrity of the site is	Woodland management, disease,
Thicks, Wantisden	woods with Quercus robur on	maintained or restored as appropriate,	atmospheric pollution.
	sandy plains; Dry oak-dominated	and ensure that the site contributes to	
	woodland.	achieving the Favourable Conservation	
		Status of its Qualifying Features by	
		maintaining or restoring:	
		The extent and distribution of qualifying	
		natural habitats;	
		The structure and function (including	
		typical species) of qualifying natural	
		habitats; and	
		The supporting processes on which	
		qualifying natural habitats rely.	
The Broads	H7210# Calcareous fens with	Ensure that the integrity of the site is	Water pollution, climate change, invasive
	Cladium mariscus and species of	maintained or restored as appropriate,	species, siltation, inappropriate water
	the Caricion davallianae	and ensure that the site contributes to	levels, hydrological changes, water
	S1016 Vertigo moulinsiana:	achieving the Favourable Conservation	abstraction, change in land management,
	Desmoulin`s whorl snail	Status of its Qualifying Features, by	inappropriate ditch management,
	H7230 Alkaline fens	maintaining or restoring;	inappropriate scrub control, changes in
	H6410 Molinia meadows on	The extent and distribution of qualifying	species distributions, public
	calcareous, peaty or clayey-silt-	natural habitats and habitats of qualifying	access/disturbance, undergrazing,
	laden soils (Molinion caeruleae)	species,	drainage, direct impact from 3rd party
	H91E0# Alluvial forests with Alnus	The structure and function (including	
	glutinosa and Fraxinus excelsior	typical species) of qualifying natural habitats,	

	(Alno-Padion, Alnion incanae, Salicion albae) H7140 Transition mires and quaking bogs H3140 Hard oligo-mesotrophic	The structure and function of the habitats of qualifying species, The supporting processes on which qualifying natural habitats and the habitats of qualifying species rely,	
	waters with benthic vegetation of Chara spp H3150 Natural eutrophic lakes with Magnopotamion or Hydrocharition-type vegetation S1355 Lutra lutra: Otter S1903 Liparis loeselii: Fen orchid S4056 Anisus vorticulus: Little	The populations of qualifying species, and, The distribution of qualifying species within the site.	
Winterton - Horsey Dunes	ramshorn whirlpool snail H2110 Embryonic shifting dunes H2120 Shifting dunes along the shoreline with Ammophila arenaria ("white dunes") H2150# Atlantic decalcified fixed dunes (Calluno-Ulicetea) H2190 Humid dune slacks, A195(B) Sterna albifrons: Little Tern	Ensure that the integrity of the site is maintained or restored as appropriate, and ensure that the site contributes to achieving the Favourable Conservation Status of its Qualifying Features by maintaining or restoring:  The extent and distribution of qualifying natural habitats;  The structure and function (including typical species) of qualifying natural habitats; and  The supporting processes on which qualifying natural habitats rely.	Inappropriate coastal management, coastal squeeze, public access/ disturbance, hydrological changes, inappropriate scrub control, inappropriate pest control, invasive species, undergrazing, air pollution.
Special Protection Areas	L		
Alde-Ore Estuary (also Ramsar site)	A081: Eurasian marsh harrier (breeding)	Ensure that the integrity of the site is maintained or restored as appropriate,	Hydrological changes, public access/disturbance, inappropriate coastal

	A132: Pied avocet (non-breeding) A132: Pied avocet (breeding) A151: Ruff (non-breeding) A162: Common redshank (non-breeding) A183: Lesser black-backed gull (breeding) A191: Sandwich tern (breeding) A195: Little tern (breeding)	and ensure that the site contributes to achieving the aims of the Wild Birds Directive, by maintaining or restoring: The extent and distribution of the habitats of the qualifying features; The structure and function of the habitats of the qualifying features; The supporting processes on which the habitats of the qualifying features rely; The population of each of the qualifying features; and The distribution of the qualifying features within the site.	management, coastal squeeze, inappropriate pest control, changes in species distributions, invasive species, air pollution, fisheries (commercial marine and estuarine) (Alde-Ore and Butley Estuaries SAC and Alde-Ore SPA)
Benacre to Easton Bavents	H1150# Coastal lagoons, A195(B) Sterna albifrons: Little tern A021(B) Botaurus stellaris: Great bittern A081(B) Circus aeruginosus: Eurasian marsh harrier	Ensure that the integrity of the site is maintained or restored as appropriate, and ensure that the site contributes to achieving the aims of the Wild Birds Directive, by maintaining or restoring; The extent and distribution of the habitats of the qualifying features, The structure and function of the habitats of the qualifying features, The supporting processes on which the habitats of the qualifying features rely, The population of each of the qualifying features, and, The distribution of the qualifying features within the site.	Public access/disturbance, water pollution, physical modification, changes in species distributions, fisheries (marine and estuarine).

1	I	I	
Breydon Water (also	Waterbird assemblage A037(NB)	Ensure that the integrity of the site is	Shooting/scaring, change in land
Ramsar Site)	Cygnus columbianus bewickii:	maintained or restored as appropriate,	management, public access/disturbance,
	Bewick swan A132(NB)	and ensure that the site contributes to	hydrological changes, fisheries (marine
	Recurvirostra avosetta: Pied	achieving the aims of the Wild Birds	and estuarine).
	avocet A140(NB) Pluvialis	Directive, by maintaining or restoring;	
	apricaria : European golden	The extent and distribution of the habitats	
	plover A142(NB) Vanellus	of the qualifying features,	
	vanellus: Northern lapwing	The structure and function of the habitats	
	A151(NB) Philomachus pugnax:	of the qualifying features,	
	Ruff A193(B) Sterna hirundo:	The supporting processes on which the	
	Common tern	habitats of the qualifying features rely,	
		The population of each of the qualifying	
		features, and,	
		The distribution of the qualifying features	
		within the site.	
Broadlands (also Ramsar	H7210# Calcareous fens with	Ensure that the integrity of the site is	Water pollution, climate change, invasive
site)	Cladium mariscus and species of	maintained or restored as appropriate,	species, siltation, inappropriate water
	the Caricion davallianae	and ensure that the site contributes to	levels, hydrological changes, water
	S1016 Vertigo moulinsiana:	achieving the Favourable Conservation	abstraction, change in land management,
	Desmoulin's whorl snail	Status of its Qualifying Features, by	inappropriate ditch management,
	H7230 Alkaline fens	maintaining or restoring;	inappropriate scrub control, changes in
	H6410 Molinia meadows on	The extent and distribution of qualifying	species distributions, public
	calcareous, peaty or clayey-silt-	natural habitats and habitats of qualifying	access/disturbance, undergrazing,
	laden soils (Molinion caeruleae)	species,	drainage, direct impact from 3rd party
	H91E0# Alluvial forests with Alnus	The structure and function (including	
	glutinosa and Fraxinus excelsior	typical species) of qualifying natural	
	(Alno-Padion, Alnion incanae,	habitats,	
	Salicion albae)	The structure and function of the habitats	
	H7140 Transition mires and	of qualifying species,	
	quaking bogs		

	H3140 Hard oligo-mesotrophic waters with benthic vegetation of Chara spp H3150 Natural eutrophic lakes with Magnopotamion or Hydrocharition-type vegetation S1355 Lutra lutra: Otter S1903 Liparis loeselii: Fen orchid S4056 Anisus vorticulus: Little ramshorn whirlpool snail	The supporting processes on which qualifying natural habitats and the habitats of qualifying species rely, The populations of qualifying species, and, The distribution of qualifying species within the site.	
Deben Estuary (also Ramsar site)	A046a: Dark bellied brent goose (non-breeding) A132: Pied avocet (non-breeding)	Ensure that the integrity of the site is maintained or restored as appropriate, and ensure that the site contributes to achieving the aims of the Wild Birds Directive, by maintaining or restoring: The extent and distribution of the habitats of the qualifying features; The structure and function of the habitats of the qualifying features; The supporting processes on which the habitats of the qualifying features rely; The population of each of the qualifying features; and The distribution of the qualifying features within the site.	Coastal squeeze, disturbance to birds, water and air pollution.
Great Yarmouth North Denes	A195 Sterna albifrons; Little tern (Breeding)	Ensure that the integrity of the site is maintained or restored as appropriate, and ensure that the site contributes to	Inappropriate coastal management, coastal squeeze, public access/disturbance, hydrological changes, inappropriate scrub control, inappropriate

Outer Thames Estuary	A001: Red-throated Diver (Non-breeding) A195: Common Tern (Breeding) A193: Little Tern (Breeding)	achieving the aims of the Wild Birds Directive, by maintaining or restoring; The extent and distribution of the habitats of the qualifying features, The structure and function of the habitats of the qualifying features, The supporting processes on which the habitats of the qualifying features rely, The population of each of the qualifying features, and, The distribution of the qualifying features within the site.  Ensure that the integrity of the site is maintained or restored as appropriate, and ensure that the site contributes to achieving the aims of the Wild Birds Directive, by maintaining or restoring: The extent and distribution of the habitats of the qualifying features; The structure and function of the habitats of the qualifying features; The population of each of the qualifying features; and The distribution of the qualifying features within the site.	pest control, invasive species, undergrazing, air pollution.  Not identified in Suffolk Coastal Final Draft Local Plan HRA. SIP identifies fisheries.
Minsmere to Walberswick	H4030 European dry heaths	Ensure that the integrity of the site is	Coastal squeeze, public
(also Ramsar site)	H1210 Annual vegetation of drift	maintained or restored as appropriate,	· · · · · · · · · · · · · · · · · · ·
(4.55 : 14.11541 51.65)	lines	and ensure that the site contributes to	distributions, invasive species,

	H1220 Perennial vegetation of	achieving the aims of the Wild Birds	inappropriate pest control, air pollution,
	stony banks	Directive, by maintaining or restoring;	water pollution, deer, fisheries
	A052(B) Anas crecca: Eurasian	The extent and distribution of the habitats	(commercial marine and estuarine)
	teal	of the qualifying features,	
	A021(B) Botaurus stellaris: Great	The structure and function of the habitats	
	bittern	of the qualifying features,	
	A081(B) Circus aeruginosus:	The supporting processes on which the	
	Eurasian marsh harrier	habitats of the qualifying features rely,	
	A082(NB) Circus cyaneus: Hen	The population of each of the qualifying	
	harrier	features, and,	
	A224(B) Caprimulgus europaeus:	The distribution of the qualifying features	
	European nightjar	within the site.	
	A056(B) Anas clypeata: Northern		
	shoveler		
	A056(NB) Anas clypeata:		
	Northern shoveler		
	A051(B) Anas strepera: Gadwall		
	A051(NB) Anas strepera: Gadwall		
	A132(B) Recurvirostra avosetta:		
	Pied avocet		
	A195(B) Sterna albifrons: Little		
	tern		
	A394(NB) Anser albifrons		
	albifrons: Greater white-fronted		
	goose		
Outer Thames Estuary	A001 (W) Gavia stellate Red-	Ensure that the integrity of the site is	Not identified in Suffolk Coastal Final Draft
	throated Diver	maintained or restored as appropriate,	Local Plan HRA. SIP identifies fisheries.
	A195 (B) Sterna hirundo Common	and ensure that the site contributes to	
	Tern	achieving the aims of the Wild Birds	
		Directive, by maintaining or restoring;	

	A193 (B) Sternula albifrons Little	The extent and distribution of the habitats	
	Tern	of the qualifying features,	
		The structure and function of the habitats	
		of the qualifying features,	
		The supporting processes on which the	
		habitats of the qualifying features rely,	
		The population of each of the qualifying	
		features, and,	
		The distribution of the qualifying features	
		within the site.	
Sandlings	A224: European nightjar	Ensure that the integrity of the site is	Changes in species distributions,
	(breeding)	maintained or restored as appropriate,	inappropriate scrub control, deer, air
	A246: Woodlark (breeding)	and ensure that the site contributes to	pollution, public access/disturbance.
		achieving the aims of the Wild Birds	
		Directive, by maintaining or restoring:	
		The extent and distribution of the habitats	
		of the qualifying features;	
		The structure and function of the habitats	
		of the qualifying features;	
		The supporting processes on which the	
		habitats of the qualifying features rely;	
		The population of each of the qualifying	
		features; and	
		The distribution of the qualifying features	
		within the site.	
Stour and Orwell Estuaries	A046a: Dark bellied brent goose	Ensure that the integrity of the site is	Coastal squeeze, disturbance to birds, air
(also Ramsar site)	(non-breeding)	maintained or restored as appropriate,	pollution and new development.
	A054: Northern pintail (non-	and ensure that the site contributes to	
	breeding)	achieving the aims of the Wild Birds	
	A132: Pied avocet (non-breeding)	Directive, by maintaining or restoring:	

A141: Grey plover (non-breeding)	The extent and distribution of the habitats	
A143: Red knot (non-breeding)	of the qualifying features;	
A149: Dunlin (non-breeding)	The structure and function of the habitats	
A156: Black-tailed godwit (non-	of the qualifying features;	
breeding)	The supporting processes on which the	
A162: Common redshank (non-	habitats of the qualifying features rely;	
breeding)	The population of each of the qualifying	
Waterbird assemblage	features; and	
	The distribution of the qualifying features	
	within the site.	

#### Appendix 4: Natural England Consultation Response

Date: 27 July 2023 Our ref: 439796

Your ref: Custom & Self Build Housing SPD - SEA HRA Screening

Ms Laura Mundy Policy and Delivery East Suffolk Council Planning Team at Riverside 4 Canning Road Lowestoft NR33 0EQ.

BY EMAIL ONLY -



Hornbeam House Crewe Business Park Electra Way Crewe Cheshire CW1 6GJ

T 0300 060 3900

Dear Ms Mundy

## Custom and Self Build Housing Supplementary Planning Document – draft SEA and HRA Screening

Thank you for your consultation request on the above dated and received by Natural England on 23<sup>rd</sup> June 2023.

Natural England is a non-departmental public body. Our statutory purpose is to ensure that the natural environment is conserved, enhanced, and managed for the benefit of present and future generations, thereby contributing to sustainable development.

#### Screening Request: Strategic Environmental Assessment

It is our advice, on the basis of the material supplied with the consultation, that, in so far as our strategic environmental interests (including but not limited to statutory designated sites, landscapes and protected species, geology and soils) are concerned, that there are unlikely to be significant environmental effects from the proposed plan.

#### Natural England do not feel that an SEA is necessary.

We have checked our records and based on the information provided, we can confirm that in our view the proposals contained within the plan will not have significant effects on sensitive sites that Natural England has a statutory duty to protect.

We are not aware of <u>significant</u> populations of protected species which are likely to be affected by the policies / proposals within the plan. It remains the case, however, that the responsible authority should provide information supporting this screening decision, sufficient to assess whether protected species are likely to be affected.

Notwithstanding this advice, Natural England does not routinely maintain locally specific data on all potential environmental assets. As a result the responsible authority should raise environmental issues that we have not identified on local or national biodiversity action plan species and/or habitats, local wildlife sites or local landscape character, with its own ecological and/or landscape advisers, local record centre, recording society or wildlife body on the local landscape and biodiversity receptors that may be affected by this plan, before determining whether an SA/SEA is necessary.

Please note that Natural England reserves the right to provide further comments on the environmental assessment of the plan beyond this SEA/SA screening stage, should the responsible authority seek our views on the scoping or environmental report stages. This includes any third party appeal against any screening decision you may make.

#### Habitats Regulations Assessment Screening Statement Custom and Self-Build Housing SPD— August 2023

For any new consu	ıltations, or t	o provide	further in	nformation	on this	consultation	please	send	your
correspondences to	0								

Yours sincerely

Sharon Jenkins Operations Delivery Consultations Team Natural England Date: 15 August 2023

Our ref: 439796

Your ref: Custom & Self Build SPD - SEA HRA

Mr Anthony Taylor Senior Planner (Policy & Delivery) East Suffolk Council

BY EMAIL ONLY -



Hornbeam House Crewe Business Park Electra Way Crewe Cheshire CW1 6GJ

T 0300 060 3900

Dear Mr Taylor

Natural England

## Custom & Self Build Housing Supplementary Planning Document - HRA Screening and the requirement for an AA

Thank you for your enquiry on the above dated and received by Natural England on 15th August 2023.

Natural England is a non-departmental public body. Our statutory purpose is to ensure that the natural environment is conserved, enhanced, and managed for the benefit of present and future generations, thereby contributing to sustainable development.

Natural England is a statutory consultee in Local and Neighbourhood planning and must be consulted on draft Local and Neighbourhood development plans and associated documents by the Parish/Town Councils or Neighbourhood Forums where they consider our interests would be affected by the proposals made.

Natural England agrees with your Authority's conclusions of your HRA screening (that no AA is required).

For any further consultations on your plan, please contact:	
Yours sincerely	
Sharon Jenkins	
Operations Delivery Consultations Team	