SOUTH Item: 7

DC/20/0745/FUL

Front ground floor extension; rear two-storey extension; roof extension to form chalet bungalow.

14 Carlford Close

Martlesham Heath

Martlesham

Suffolk

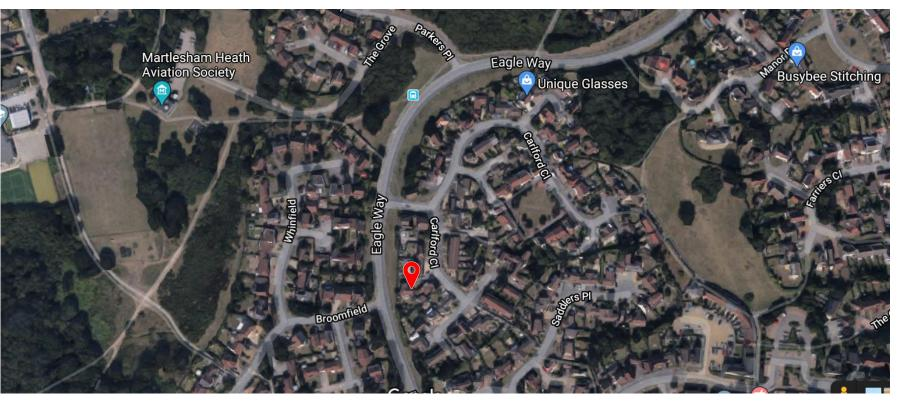
IP5 3TB



Site Location Plan

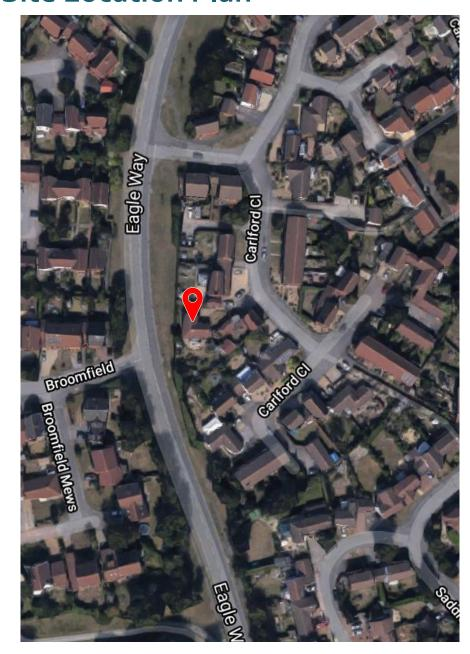



SITE LOCATION PLAN (1:1250)



https://www.google.com/maps/@52.0621324,1.2683314,139m /data=!3m1!1e3

Site Location Plan





https://www.google.com/maps/@52.0620466,1.2678067,277m/data=!3m1!

Photographs







Site







Views from rear garden

Streetscene

https://www.google.com/maps/@52.0620173,1.2677182,3a,75y,66.75h,87.76 t/data=!3m6!1e1!3m4!1srKGZPpZLpJDLmOBPe1B2gA!2e0!7i13312!8i6656













Photographs







Photographs from adjoining properties



From no. 22's ground floor



From no. 22's first floor



From no. 24's rear garden



From no. 24's rear garden

Proposed block plan, proposed extensions shaded red



BLOCK PLAN (1:500)

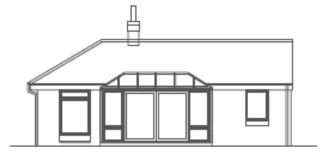
Existing elevations





FRONT ELEVATION (1:100)





REAR ELEVATION (1:100)

Proposed elevations



SIDE (EAST) ELEVATION (1:100)

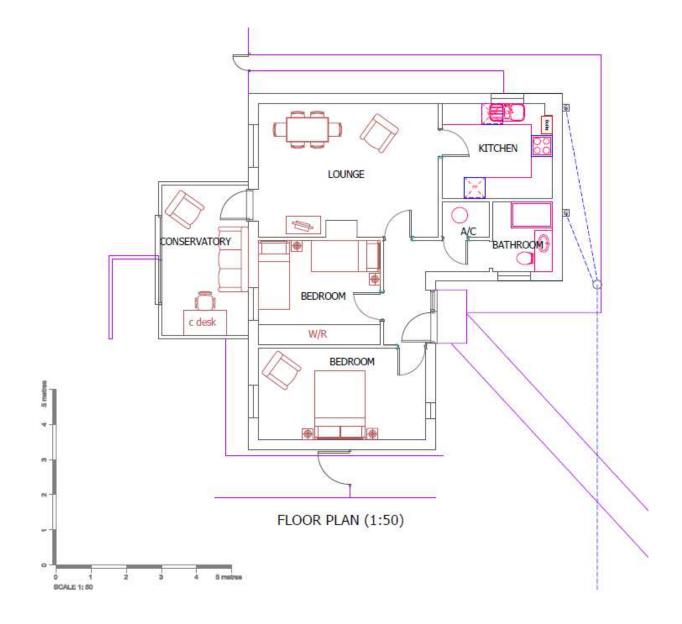
REAR ELEVATION (1:100)



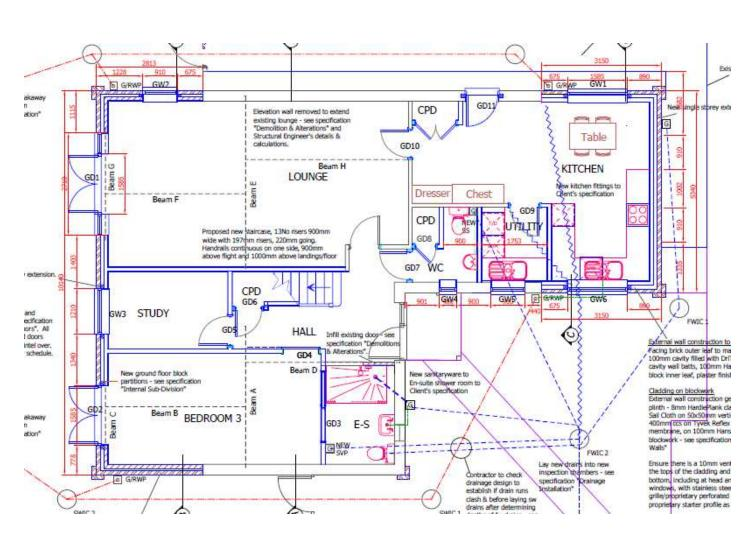
SIDE (WEST) ELEVATION (1:100)

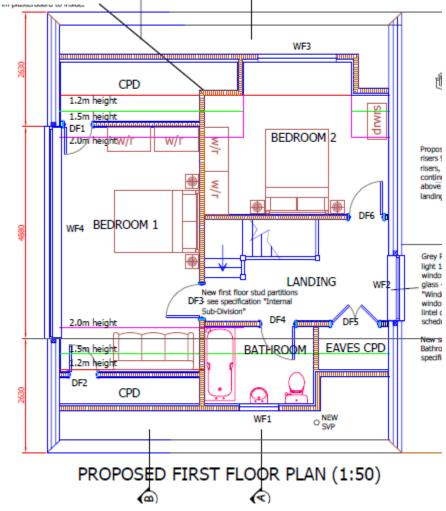
FRONT ELEVATION (1:100)

Existing floor plans



Proposed floor plans





Recommendation

Delegate to the Head of Planning and Coastal Management