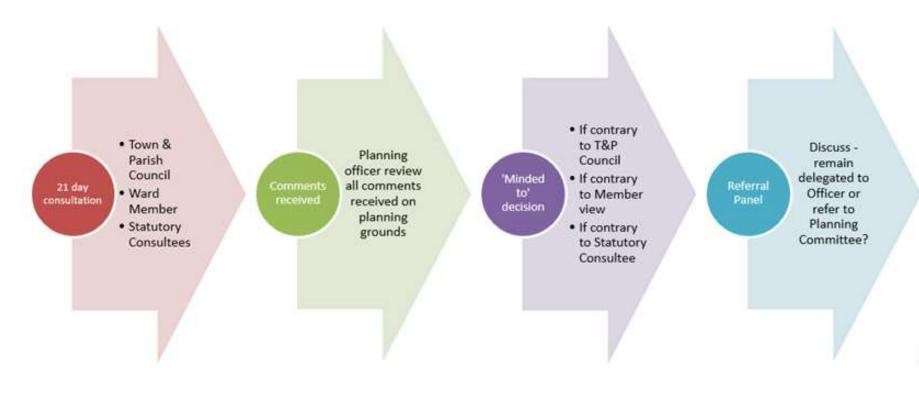
Appendix A: Diagram explaining the process through which Planning Applications can trigger the Referral Process and reach the Planning Referral Panel.

Referral Process





Appendix B: Major, Minors and Others at North and South Planning Committees between 1 April 2021 and 31 March 2022, with overall proportions, details by month and by ward.

Figure 1: Number of Majors, Minors and Others items at North/South Planning Committee between 1 April 2021 and 31 March 2022.

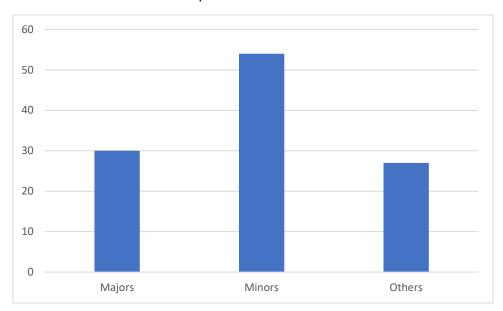


Figure 2: Items at North / South Planning Committees between 1 April 2021 and 31 March 2022, in terms of the proportion of Majors, Minors and Others

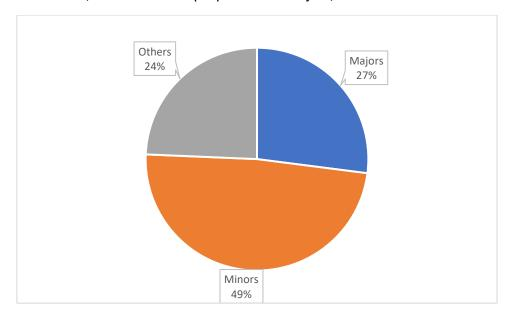


Figure 3: The proportions of Major, Minors and Other items at North / South Planning Committee within each ward between 1 April 2021 and 31 March 2022

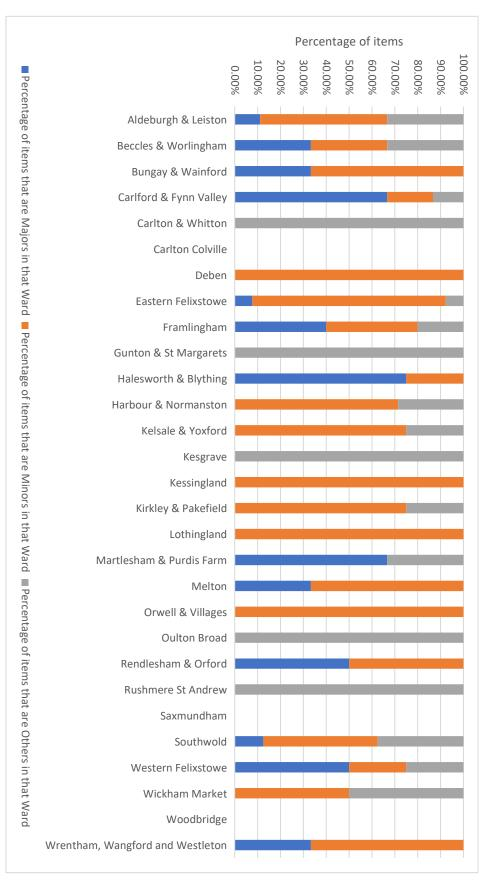
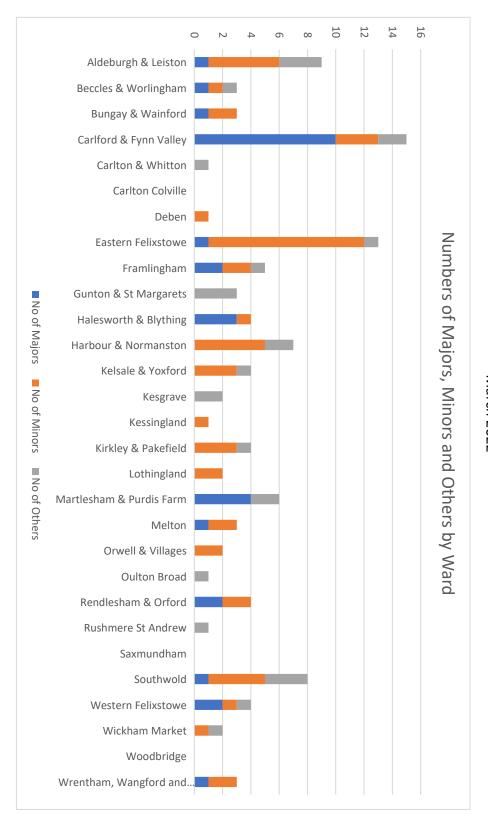


Figure 4: The numbers of Major, Minors and Other items at North / South Planning Committee within each ward between 1 April 2021 and 31 March 2022



Appendix C: The reasons items were at North and South Planning Committees between 1 April 2021 and 31 March 2022, with overall proportions, details by month and by ward.

Figure 1: The proportion of items at Planning Committee because of an ESC Connection / Referred by Panel /called in directly (e.g. referred by Head of Service) for the period 1 April 2021 - 31 March 2022

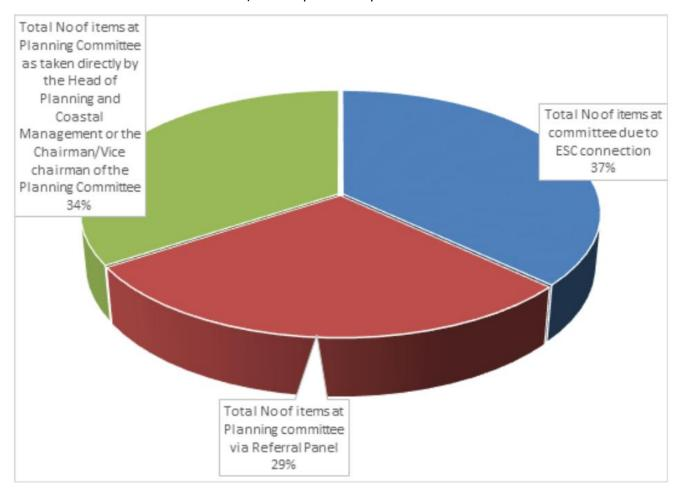


Figure 2: Reason items were at committee as a percentage of the number of items presented each month (1 April 2021 - 31 March 2022)

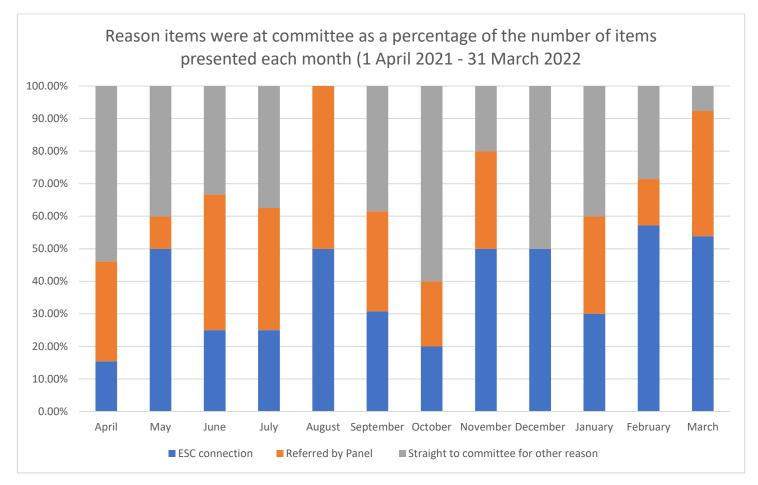


Figure 3: Number of items at North and South Planning Committees per month (1 April 2021 - 31 March 2022)

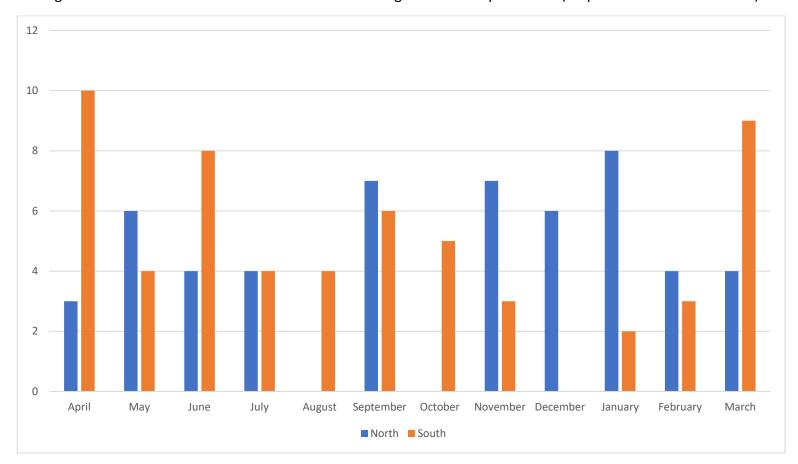


Figure 4: Number of Items at Committee by Ward (1 April 2021 - 31 March 2022)

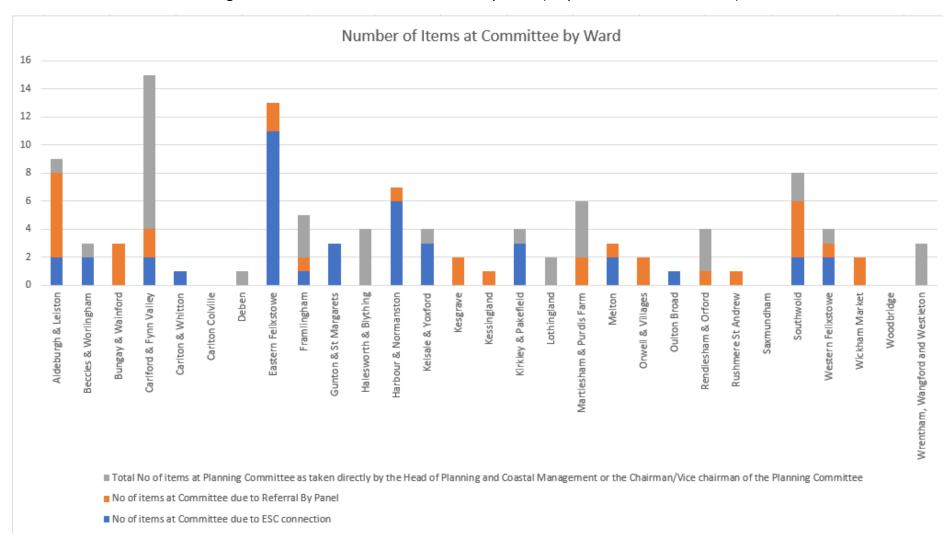


Figure 5: The proportion of items at Committee for each reason within each ward between 1 April 2021 and 31 March 2022 Percentage of items per ward at committee for each reason 100.00% 90.00% 80.00% 70.00% 50.00% 40.00% 30.00% 20.00% 10.00% 0.00% Kesgrave Melton Bungay & Wainford Carlton & Whitton Carlton Colville Halesworth & Blything Kirkley & Pakefield Wrentham, Wangford and Westleton Aldeburgh & Leiston Beccles & Worlingham Carlford & Fynn Valley Framlingham Gunton & St Margarets Harbour & Normanston Kelsale & Yoxford Kessingland Lothingland Purdis Farm Orwell & Villages Rendlesham & Orford Rushmere St Andrew Saxmundham Western Felixstowe Wickham Market Woodbridge ■ Percentage of items Planning Committee as taken directly by the Head of Planning and Coastal Management the Chairman/Vice chairman of the Planning Committee Percentage of items at Committee due to Referral by Panel Percentage of items at committee due to ESC connection

